Tairawhiti Traffic and Parking Bylaw 2021: Resolution Register

Related information: The following reolutions were made by the Gisborne District Council on 13 December 2021 and form the complete register of resolutions to date accompanying the Tairawhiti Traffic and Parking bylaw 2021. This register will be available at line at the GDC website and as hardcopy by request.

The following resolution is made under clause 8 of the Tairāwhiti Traffic and Parking Bylaw 2021 ("Bylaw"). A driver or person in charge of a vehicle parked in a Parking Machine Restricted Area must ensure:

(a) the relevant parking machine for the parking space indicates that the prescribed parking fee specified in column J has been paid for the time that the vehicle is parked, and

(b) the vehicle is not parked for a continuous period exceeding the time limit specified in column I.

In this resolution, unless the context otherwise requires:


(a) terms have the same meaning as they do in the Bylaw; and

(b) Parking Machine Restricted Area means any area described in Table 1 below, being a place on the road specified in column C, from the side road centreline or feature specified in column D, for the distance from the side road centreline or feature specified in column E, on the side of the road indicated in column F

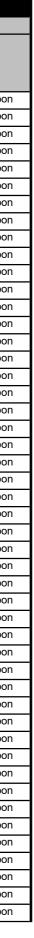
The installation of all parking machines and traffic control devices for the Parking Machine Restricted Areas are authorised for the purposes of the Bylaw, and the Land Transport Rule: Traffic Control Devices 2004.

Table 1: Resolutions concerning concering Parking Meter locations under clause 8 of the Traffic and parking bylaw 2021

							Columns			
Α	В	C	D	E	F	G	н	1	J	К
Resoluti	Field # ID.	Road	Intersection	Displacem	Side	Asset Type	Description	Time Limit (hours)	Cost	Hours Chargeable
on ID#				ent (metres)						
1.1	29A	Bright Street	Gladstone Road	40	RHS	Parking Meter	Single Space Meter	2hr time limits	\$2 Per Hour	Mon - Fri 8am - 5pm and Sat 9am - 12 noon
1.2	29B	Bright Street	Gladstone Road	40	RHS	Parking Meter	Single Space Meter	2hr time limits	\$2 Per Hour	Mon - Fri 8am - 5pm and Sat 9am - 12 noon
1.3	30	Bright Street	Gladstone Road	46	RHS	Parking Meter	Single Space Meter	2hr time limits	\$2 Per Hour	Mon - Fri 8am - 5pm and Sat 9am - 12 noon
1.4	31	Bright Street	Gladstone Road	53	RHS	Parking Meter	Single Space Meter	2hr time limits	\$2 Per Hour	Mon - Fri 8am - 5pm and Sat 9am - 12 noon
1.5	32	Bright Street	Gladstone Road	60	RHS	Parking Meter	Single Space Meter	2hr time limits	\$2 Per Hour	Mon - Fri 8am - 5pm and Sat 9am - 12 noon
1.6	33	Bright Street	Gladstone Road	67	RHS	Parking Meter	Single Space Meter	2hr time limits	\$2 Per Hour	Mon - Fri 8am - 5pm and Sat 9am - 12 noon
1.7	34	Bright Street	Gladstone Road	73	RHS	Parking Meter	Single Space Meter	2hr time limits	\$2 Per Hour	Mon - Fri 8am - 5pm and Sat 9am - 12 noon
1.8	35	Bright Street	Gladstone Road	79	RHS	Parking Meter	Single Space Meter	2hr time limits	\$2 Per Hour	Mon - Fri 8am - 5pm and Sat 9am - 12 noon
1.9	36	Bright Street	Gladstone Road	86	RHS	Parking Meter	Single Space Meter	2hr time limits	\$2 Per Hour	Mon - Fri 8am - 5pm and Sat 9am - 12 noon
1.10	37	Bright Street	Gladstone Road	97	RHS	Parking Meter	Single Space Meter	2hr time limits	\$2 Per Hour	Mon - Fri 8am - 5pm and Sat 9am - 12 noon
1.11	38	Bright Street	Gladstone Road	110	RHS	Parking Meter	Single Space Meter	2hr time limits	\$2 Per Hour	Mon - Fri 8am - 5pm and Sat 9am - 12 noon
1.12	38A	Bright Street	Gladstone Road	126	RHS	Parking Meter	Single Space Meter	2hr time limits	\$2 Per Hour	Mon - Fri 8am - 5pm and Sat 9am - 12 noon
1.13	39	Bright Street	Gladstone Road	126	LHS	Parking Meter	Single Space Meter	2hr time limits	\$2 Per Hour	Mon - Fri 8am - 5pm and Sat 9am - 12 noon
1.14	39A	Bright Street	Gladstone Road	126	LHS	Parking Meter	Single Space Meter	2hr time limits	\$2 Per Hour	Mon - Fri 8am - 5pm and Sat 9am - 12 noon
1.15	40	Bright Street	Gladstone Road	114	LHS	Parking Meter	Single Space Meter	2hr time limits	\$2 Per Hour	Mon - Fri 8am - 5pm and Sat 9am - 12 noon
1.16	41	Bright Street	Gladstone Road	104	LHS	Parking Meter	Single Space Meter	2hr time limits	\$2 Per Hour	Mon - Fri 8am - 5pm and Sat 9am - 12 noon
1.17	42	Bright Street	Gladstone Road	104	LHS	Parking Meter	Single Space Meter	2hr time limits	\$2 Per Hour	Mon - Fri 8am - 5pm and Sat 9am - 12 noon
1.18	43	Bright Street	Gladstone Road	85	LHS	Parking Meter	Single Space Meter	2hr time limits	\$2 Per Hour	Mon - Fri 8am - 5pm and Sat 9am - 12 noon
1.19	44	Bright Street	Gladstone Road	85	LHS	Parking Meter	Single Space Meter	2hr time limits	\$2 Per Hour	Mon - Fri 8am - 5pm and Sat 9am - 12 noon
1.20	45	Bright Street	Gladstone Road	67	LHS	Parking Meter	Single Space Meter	2hr time limits	\$2 Per Hour	Mon - Fri 8am - 5pm and Sat 9am - 12 noon
1.21	46	Bright Street	Gladstone Road	56	LHS	Parking Meter	Single Space Meter	2hr time limits	\$2 Per Hour	Mon - Fri 8am - 5pm and Sat 9am - 12 noon
1.22	47	Bright Street	Gladstone Road	56	LHS	Parking Meter	Single Space Meter	2hr time limits	\$2 Per Hour	Mon - Fri 8am - 5pm and Sat 9am - 12 noon
1.23	48	Bright Street	Gladstone Road	40	LHS	Parking Meter	Single Space Meter	2hr time limits	\$2 Per Hour	Mon - Fri 8am - 5pm and Sat 9am - 12 noon
1.24	49	Bright Street	Gladstone Road	40	LHS	Parking Meter	Single Space Meter	2hr time limits	\$2 Per Hour	Mon - Fri 8am - 5pm and Sat 9am - 12 noon
1.25	196	Bright Street	Gladstone Road	23	LHS	Parking Meter	Single Space Meter	2hr time limits	\$2 Per Hour	Mon - Fri 8am - 5pm and Sat 9am - 12 noon
1.26	197	Bright Street	Gladstone Road	23	LHS	Parking Meter	Single Space Meter	2hr time limits	\$2 Per Hour	Mon - Fri 8am - 5pm and Sat 9am - 12 noon
1.27	198	Bright Street	Gladstone Road	13	LHS	Parking Meter	Single Space Meter	2hr time limits	\$2 Per Hour	Mon - Fri 8am - 5pm and Sat 9am - 12 noon
1.28	199	Bright Street	Gladstone Road	13	LHS	Parking Meter	Single Space Meter	2hr time limits	\$2 Per Hour	Mon - Fri 8am - 5pm and Sat 9am - 12 noon
1.29	121	Bright Street	Palmerston Road	66	LHS	Parking Meter	Single Space Meter	2hr time limits	\$2 Per Hour	Mon - Fri 8am - 5pm and Sat 9am - 12 noon
1.30	122	Bright Street	Palmerston Road	66	LHS	Parking Meter	Single Space Meter	2hr time limits	\$2 Per Hour	Mon - Fri 8am - 5pm and Sat 9am - 12 noon
1.31	123	Bright Street	Palmerston Road	53	LHS	Parking Meter	Single Space Meter	2hr time limits	\$2 Per Hour	Mon - Fri 8am - 5pm and Sat 9am - 12 noon



	В	C	D	E		G	Н		•	K
Resoluti on ID#	Field # ID.	Road	Intersection	Displacem ent (metres)	Side	Asset Type	Description	Time Limit (hours)	Cost	Hours Chargeable
1.32	124	Bright Street	Palmerston Road	53	LHS	Parking Meter	Single Space Meter	2hr time limits	\$2 Per Hour	Mon - Fri 8am - 5pm and Sat 9am - 12 noon
1.33	125	Bright Street	Palmerston Road	40	LHS	Parking Meter	Single Space Meter	2hr time limits	\$2 Per Hour	Mon - Fri 8am - 5pm and Sat 9am - 12 noon
1.34	126	Bright Street	Palmerston Road	40	LHS	Parking Meter	Single Space Meter	2hr time limits	\$2 Per Hour	Mon - Fri 8am - 5pm and Sat 9am - 12 noon
1.35	128	Bright Street	Palmerston Road	24	RHS	Parking Meter	Single Space Meter	2hr time limits	\$2 Per Hour	Mon - Fri 8am - 5pm and Sat 9am - 12 noon
1.36	129	Bright Street	Palmerston Road	24	RHS	Parking Meter	Single Space Meter	2hr time limits	\$2 Per Hour	Mon - Fri 8am - 5pm and Sat 9am - 12 noon
1.37	130	Bright Street	Palmerston Road	39	RHS	Parking Meter	Single Space Meter	2hr time limits	\$2 Per Hour	Mon - Fri 8am - 5pm and Sat 9am - 12 noon
1.38	131	Bright Street	Palmerston Road	58	RHS	Parking Meter	Single Space Meter	2hr time limits	\$2 Per Hour	Mon - Fri 8am - 5pm and Sat 9am - 12 noon
1.39	132	Bright Street	Palmerston Road	73	RHS	Parking Meter	Single Space Meter	2hr time limits	\$2 Per Hour	Mon - Fri 8am - 5pm and Sat 9am - 12 noon
1.40	133	Bright Street	Palmerston Road	73	RHS	Parking Meter	Single Space Meter	2hr time limits	\$2 Per Hour	Mon - Fri 8am - 5pm and Sat 9am - 12 noon
1.41	706	Customhouse St	Gladstone Road	35	RHS	Parking Meter	Single Space Meter	8 Hour Time Limit	\$2 Per Hour	Mon - Fri 8am - 5pm and Sat 9am - 12 noon
1.42	707	Customhouse St	Gladstone Road	41	RHS	Parking Meter	Single Space Meter	8 Hour Time Limit	\$2 Per Hour	Mon - Fri 8am - 5pm and Sat 9am - 12 noon
1.43	708	Customhouse St	Gladstone Road	91	RHS	Parking Meter	Single Space Meter	8 Hour Time Limit	\$2 Per Hour	Mon - Fri 8am - 5pm and Sat 9am - 12 noon
1.44	709	Customhouse St	Gladstone Road	98	RHS	Parking Meter	Single Space Meter	8 Hour Time Limit	\$2 Per Hour	Mon - Fri 8am - 5pm and Sat 9am - 12 noon
1.45	710	Customhouse St	Gladstone Road	104	RHS	Parking Meter	Single Space Meter	8 Hour Time Limit	\$2 Per Hour	Mon - Fri 8am - 5pm and Sat 9am - 12 noon
1.46	711	Customhouse St	Gladstone Road	110	RHS	Parking Meter	Single Space Meter	8 Hour Time Limit	\$2 Per Hour	Mon - Fri 8am - 5pm and Sat 9am - 12 noon
1.47	12	Derby Street	Gladstone Road	12	RHS	Parking Meter	Single Space Meter	2hr time limits	\$1.50 Per Hour	Mon - Fri 8am - 5pm and Sat 9am - 12 noon
1.48	13	Derby Street	Gladstone Road	12	RHS	Parking Meter	Single Space Meter	2hr time limits	\$1.50 Per Hour	Mon - Fri 8am - 5pm and Sat 9am - 12 noon
1.49	14	Derby Street	Gladstone Road	24	RHS	Parking Meter	Single Space Meter	2hr time limits	\$1.50 Per Hour	Mon - Fri 8am - 5pm and Sat 9am - 12 noon
1.50	15	Derby Street	Gladstone Road	24	RHS	Parking Meter	Single Space Meter	2hr time limits	\$1.50 Per Hour	Mon - Fri 8am - 5pm and Sat 9am - 12 noon
1.51	16	Derby Street	Gladstone Road	36	RHS	Parking Meter	Single Space Meter	2hr time limits	\$1.50 Per Hour	Mon - Fri 8am - 5pm and Sat 9am - 12 noon
1.52	17	Derby Street	Gladstone Road	36	RHS	Parking Meter	Single Space Meter	2hr time limits	\$1.50 Per Hour	Mon - Fri 8am - 5pm and Sat 9am - 12 noon
1.53	18	Derby Street	Gladstone Road	51	RHS	Parking Meter	Single Space Meter	2hr time limits	\$1.50 Per Hour	Mon - Fri 8am - 5pm and Sat 9am - 12 noon
1.54	19	Derby Street	Gladstone Road	61	RHS	Parking Meter	Single Space Meter	2hr time limits	\$1.50 Per Hour	Mon - Fri 8am - 5pm and Sat 9am - 12 noon
1.55	20	Derby Street	Gladstone Road	61	RHS	Parking Meter	Single Space Meter	2hr time limits	\$1.50 Per Hour	Mon - Fri 8am - 5pm and Sat 9am - 12 noon
1.56	20	Derby Street	Gladstone Road	68	LHS	Parking Meter	Single Space Meter	2hr time limits	\$1.50 Per Hour	Mon - Fri 8am - 5pm and Sat 9am - 12 noon
1.57	22	Derby Street	Gladstone Road	68	LHS	Parking Meter	Single Space Meter	2hr time limits	\$1.50 Per Hour	Mon - Fri 8am - 5pm and Sat 9am - 12 noon
1.58	23	Derby Street	Gladstone Road	45	LHS	Parking Meter	Single Space Meter	2hr time limits	\$1.50 Per Hour	Mon - Fri 8am - 5pm and Sat 9am - 12 noon
1.59	23	Derby Street	Gladstone Road	45	LHS	Parking Meter	Single Space Meter	2hr time limits	\$1.50 Per Hour	Mon - Fri 8am - 5pm and Sat 9am - 12 noon
1.60	25	Derby Street	Gladstone Road	38	LHS	Parking Meter	Single Space Meter	2hr time limits	\$1.50 Per Hour	Mon - Fri 8am - 5pm and Sat 9am - 12 noon
1.61	26	Derby Street	Gladstone Road	19	LHS	Parking Meter	Single Space Meter	2hr time limits	\$1.50 Per Hour	Mon - Fri 8am - 5pm and Sat 9am - 12 noon
1.62	20	Derby Street	Gladstone Road	19	LHS	Parking Meter	Single Space Meter	2hr time limits	\$1.50 Per Hour	Mon - Fri 8am - 5pm and Sat 9am - 12 noon
1.63	173	Derby Street	Palmerston Road	143	LHS	Parking Meter	Single Space Meter	2hr time limits	\$1.50 Per Hour	Mon - Fri 8am - 5pm and Sat 9am - 12 noon
1.64	173	Derby Street	Palmerston Road	131	LHS	Parking Meter	Single Space Meter	2hr time limits	\$1.50 Per Hour	Mon - Fri 8am - 5pm and Sat 9am - 12 noon
1.65	174	Derby Street	Palmerston Road	131	LHS	Parking Meter	Single Space Meter	2hr time limits	\$1.50 Per Hour	Mon - Fri 8am - 5pm and Sat 9am - 12 noon
1.66	175	Derby Street	Palmerston Road	115	LHS	Parking Meter	Single Space Meter	2hr time limits	\$1.50 Per Hour	Mon - Fri 8am - 5pm and Sat 9am - 12 noon
1.67	170	Derby Street	Palmerston Road	115	LHS	Parking Meter	Single Space Meter	2hr time limits	\$1.50 Per Hour	Mon - Fri 8am - 5pm and Sat 9am - 12 noon
1.68	177	Derby Street	Palmerston Road	102	LHS	Parking Meter	Single Space Meter	2hr time limits	\$1.50 Per Hour	Mon - Fri 8am - 5pm and Sat 9am - 12 noon
		Derby Street		102	LHS	-	Single Space Meter	2hr time limits	\$1.50 Per Hour	Mon - Fri 8am - 5pm and Sat 9am - 12 noon
1.69	179 181	,	Palmerston Road Palmerston Road	102	RHS	Parking Meter	Single Space Meter	2hr time limits	\$1.50 Per Hour \$1.50 Per Hour	Mon - Fri 8am - 5pm and Sat 9am - 12 noon Mon - Fri 8am - 5pm and Sat 9am - 12 noon
1.70		Derby Street				Parking Meter			-	-
1.71	182	Derby Street	Palmerston Road	145	RHS	Parking Meter	Single Space Meter	2hr time limits	\$1.50 Per Hour	Mon - Fri 8am - 5pm and Sat 9am - 12 noon
1.72	183	Derby Street	Palmerston Road	145	RHS	Parking Meter	Single Space Meter	2hr time limits	\$1.50 Per Hour	Mon - Fri 8am - 5pm and Sat 9am - 12 noon
1.73	29	Gladstone Road	Bright Street	90	LHS	Parking Meter	Single Space Meter	2hr time limits	\$2 Per Hour	Mon - Fri 8am - 5pm and Sat 9am - 12 noon
1.74	134	Gladstone Road	Bright Street	19	RHS	Parking Meter	Single Space Meter	2hr time limits	\$2 Per Hour	Mon - Fri 8am - 5pm and Sat 9am - 12 noon
1.75	134A	Gladstone Road	Bright Street	12	RHS	Parking Meter	Single Space Meter	2hr time limits	\$2 Per Hour	Mon - Fri 8am - 5pm and Sat 9am - 12 noon
1.76	82A	Gladstone Road	Customhouse Street		LHS	Parking Meter	Single Space Meter	2hr time limits	\$2 Per Hour	Mon - Fri 8am - 5pm and Sat 9am - 12 noon
1.77	1	Gladstone Road	Derby Street	87	LHS	Parking Meter	Single Space Meter	2hr time limits	\$2 Per Hour	Mon - Fri 8am - 5pm and Sat 9am - 12 noon
1.78	2	Gladstone Road	Derby Street	81	LHS	Parking Meter	Single Space Meter	2hr time limits	\$2 Per Hour	Mon - Fri 8am - 5pm and Sat 9am - 12 noon
1.79	3	Gladstone Road	Derby Street	75	LHS	Parking Meter	Single Space Meter	2hr time limits	\$2 Per Hour	Mon - Fri 8am - 5pm and Sat 9am - 12 noon



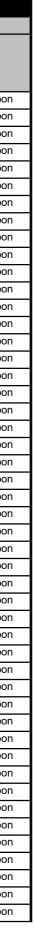
				erning c	onceri			er clause 8 of t	he Traffic a	nd parking bylaw 2021
A Deceluti	B Field # ID.	C	D	E	F	G	H	Time Limit (hours)	J	K
Resoluti on ID#	riela # ID.	Road	Intersection	Displacem ent (metres)	Side	Asset Type	Description	Time Limit (hours)	Cost	Hours Chargeable
1.80	4	Gladstone Road	Derby Street	68	LHS	Parking Meter	Single Space Meter	2hr time limits	\$2 Per Hour	Mon - Fri 8am - 5pm and Sat 9am - 12 noon
1.81	5	Gladstone Road	Derby Street	61	LHS	Parking Meter	Single Space Meter	2hr time limits	\$2 Per Hour	Mon - Fri 8am - 5pm and Sat 9am - 12 noon
1.82	6	Gladstone Road	Derby Street	47	LHS	Parking Meter	Single Space Meter	2hr time limits	\$2 Per Hour	Mon - Fri 8am - 5pm and Sat 9am - 12 noon
1.83	7	Gladstone Road	Derby Street	41	LHS	Parking Meter	Single Space Meter	2hr time limits	\$2 Per Hour	Mon - Fri 8am - 5pm and Sat 9am - 12 noon
1.84	8	Gladstone Road	Derby Street	35	LHS	Parking Meter	Single Space Meter	2hr time limits	\$2 Per Hour	Mon - Fri 8am - 5pm and Sat 9am - 12 noon
1.85	9	Gladstone Road	Derby Street	29	LHS	Parking Meter	Single Space Meter	2hr time limits	\$2 Per Hour	Mon - Fri 8am - 5pm and Sat 9am - 12 noon
1.86	10	Gladstone Road	Derby Street	23	LHS	Parking Meter	Single Space Meter	2hr time limits	\$2 Per Hour	Mon - Fri 8am - 5pm and Sat 9am - 12 noon
1.87	11	Gladstone Road	Derby Street	15	LHS	Parking Meter	Single Space Meter	2hr time limits	\$2 Per Hour	Mon - Fri 8am - 5pm and Sat 9am - 12 noon
1.88	184	Gladstone Road	Derby Street	9	RHS	Parking Meter	Single Space Meter	2hr time limits	\$2 Per Hour	Mon - Fri 8am - 5pm and Sat 9am - 12 noon
1.89	185	Gladstone Road	Derby Street	15	RHS	Parking Meter	Single Space Meter	2hr time limits	\$2 Per Hour	Mon - Fri 8am - 5pm and Sat 9am - 12 noon
1.90	186	Gladstone Road	Derby Street	21	RHS	Parking Meter	Single Space Meter	2hr time limits	\$2 Per Hour	Mon - Fri 8am - 5pm and Sat 9am - 12 noon
1.91	187	Gladstone Road	Derby Street	27	RHS	Parking Meter	Single Space Meter	2hr time limits	\$2 Per Hour	Mon - Fri 8am - 5pm and Sat 9am - 12 noon
1.92	188	Gladstone Road	Derby Street	33	RHS	Parking Meter	Single Space Meter	2hr time limits	\$2 Per Hour	Mon - Fri 8am - 5pm and Sat 9am - 12 noon
1.93	189	Gladstone Road	Derby Street	39	RHS	Parking Meter	Single Space Meter	2hr time limits	\$2 Per Hour	Mon - Fri 8am - 5pm and Sat 9am - 12 noon
1.94	190	Gladstone Road	Derby Street	45	RHS	Parking Meter	Single Space Meter	2hr time limits	\$2 Per Hour	Mon - Fri 8am - 5pm and Sat 9am - 12 noon
1.95	191	Gladstone Road	Derby Street	51	RHS	Parking Meter	Single Space Meter	2hr time limits	\$2 Per Hour	Mon - Fri 8am - 5pm and Sat 9am - 12 noon
1.96	192	Gladstone Road	Derby Street	57	RHS	Parking Meter	Single Space Meter	2hr time limits	\$2 Per Hour	Mon - Fri 8am - 5pm and Sat 9am - 12 noon
1.97	193	Gladstone Road	Derby Street	63	RHS	Parking Meter	Single Space Meter	2hr time limits	\$2 Per Hour	Mon - Fri 8am - 5pm and Sat 9am - 12 noon
1.98	194	Gladstone Road	Derby Street	69	RHS	Parking Meter	Single Space Meter	2hr time limits	\$2 Per Hour	Mon - Fri 8am - 5pm and Sat 9am - 12 noon
1.99	195	Gladstone Road	Derby Street	75	RHS	Parking Meter	Single Space Meter	2hr time limits	\$2 Per Hour	Mon - Fri 8am - 5pm and Sat 9am - 12 noon
1.100	27A	Gladstone Road	Grey Street	50	LHS	Parking Meter	Single Space Meter	2hr time limits	\$2 Per Hour	Mon - Fri 8am - 5pm and Sat 9am - 12 noon
1.101	52	Gladstone Road	Lowe Street	94	LHS	Parking Meter	Single Space Meter	2hr time limits	\$2 Per Hour	Mon - Fri 8am - 5pm and Sat 9am - 12 noon
1.102	52A	Gladstone Road	Lowe Street	87	LHS	Parking Meter	Single Space Meter	2hr time limits	\$2 Per Hour	Mon - Fri 8am - 5pm and Sat 9am - 12 noon
1.102	115	Gladstone Road	Lowe Street	14	RHS	Parking Meter	Single Space Meter	2hr time limits	\$2 Per Hour	Mon - Fri 8am - 5pm and Sat 9am - 12 noon
1.103	115A	Gladstone Road	Lowe Street	21	RHS	Parking Meter	Single Space Meter	2hr time limits	\$2 Per Hour \$2 Per Hour	Mon - Fri 8am - 5pm and Sat 9am - 12 noon
1.104	50	Gladstone Road	Peel Street	89	LHS	Ţ	<u> </u>	2hr time limits	\$2 Per Hour	Mon - Fri 8am - 5pm and Sat 9am - 12 noon
		Gladstone Road				Parking Meter	Single Space Meter	2hr time limits		•
1.106	50A		Peel Street	84	LHS	Parking Meter	Single Space Meter		\$2 Per Hour	Mon - Fri 8am - 5pm and Sat 9am - 12 noon Mon - Fri 8am - 5pm and Sat 9am - 12 noon
1.107	117	Gladstone Road	Peel Street	12	RHS	Parking Meter	Single Space Meter	2hr time limits	\$2 Per Hour	1
1.108	117A	Gladstone Road	Peel Street	19	RHS	Parking Meter	Single Space Meter	2hr time limits	\$2 Per Hour	Mon - Fri 8am - 5pm and Sat 9am - 12 noon
1.109	28	Grey Street	Gladstone Road	50	RHS	Parking Meter	Single Space Meter	2hr time limits	\$1.50 Per Hour	Mon - Fri 8am - 5pm and Sat 9am - 12 noon
1.110	146	Grey Street	Palmerston Road	97	LHS	Parking Meter	Single Space Meter	2hr time limits	\$1.50 Per Hour	Mon - Fri 8am - 5pm and Sat 9am - 12 noon
1.111	147	Grey Street	Palmerston Road	93	LHS	Parking Meter	Single Space Meter	2hr time limits	\$1.50 Per Hour	Mon - Fri 8am - 5pm and Sat 9am - 12 noon
1.112	148	Grey Street	Palmerston Road	90	LHS	Parking Meter	Single Space Meter	2hr time limits	\$1.50 Per Hour	Mon - Fri 8am - 5pm and Sat 9am - 12 noon
1.113	149	Grey Street	Palmerston Road	86	LHS	Parking Meter	Single Space Meter	2hr time limits	\$1.50 Per Hour	Mon - Fri 8am - 5pm and Sat 9am - 12 noon
1.114	150	Grey Street	Palmerston Road	82	LHS	Parking Meter	Single Space Meter	2hr time limits	\$1.50 Per Hour	Mon - Fri 8am - 5pm and Sat 9am - 12 noon
1.115	151	Grey Street	Palmerston Road	14	RHS	Parking Meter	Single Space Meter	2hr time limits	\$1.50 Per Hour	Mon - Fri 8am - 5pm and Sat 9am - 12 noon
1.116	152	Grey Street	Palmerston Road	17	RHS	Parking Meter	Single Space Meter	2hr time limits	\$1.50 Per Hour	Mon - Fri 8am - 5pm and Sat 9am - 12 noon
1.117	153	Grey Street	Palmerston Road	20	RHS	Parking Meter	Single Space Meter	2hr time limits	\$1.50 Per Hour	Mon - Fri 8am - 5pm and Sat 9am - 12 noon
1.118	154	Grey Street	Palmerston Road	23	RHS	Parking Meter	Single Space Meter	2hr time limits	\$1.50 Per Hour	Mon - Fri 8am - 5pm and Sat 9am - 12 noon
1.119	155	Grey Street	Palmerston Road	41	RHS	Parking Meter	Single Space Meter	2hr time limits	\$1.50 Per Hour	Mon - Fri 8am - 5pm and Sat 9am - 12 noon
1.120	156	Grey Street	Palmerston Road	44	RHS	Parking Meter	Single Space Meter	2hr time limits	\$1.50 Per Hour	Mon - Fri 8am - 5pm and Sat 9am - 12 noon
1.121	157	Grey Street	Palmerston Road	47	RHS	Parking Meter	Single Space Meter	2hr time limits	\$1.50 Per Hour	Mon - Fri 8am - 5pm and Sat 9am - 12 noon
1.122	158	Grey Street	Palmerston Road	61	RHS	Parking Meter	Single Space Meter	2hr time limits	\$1.50 Per Hour	Mon - Fri 8am - 5pm and Sat 9am - 12 noon
1.123	159	Grey Street	Palmerston Road	64	RHS	Parking Meter	Single Space Meter	2hr time limits	\$1.50 Per Hour	Mon - Fri 8am - 5pm and Sat 9am - 12 noon
1.124	160	Grey Street	Palmerston Road	67	RHS	Parking Meter	Single Space Meter	2hr time limits	\$1.50 Per Hour	Mon - Fri 8am - 5pm and Sat 9am - 12 noon
1.125	161	Grey Street	Palmerston Road	78	RHS	Parking Meter	Single Space Meter	2hr time limits	\$1.50 Per Hour	Mon - Fri 8am - 5pm and Sat 9am - 12 noon
1.126	162	Grey Street	Palmerston Road	92	RHS	Parking Meter	Single Space Meter	2hr time limits	\$1.50 Per Hour	Mon - Fri 8am - 5pm and Sat 9am - 12 noon
1.127	163	Grey Street	Palmerston Road	95	RHS	Parking Meter	Single Space Meter	2hr time limits	\$1.50 Per Hour	Mon - Fri 8am - 5pm and Sat 9am - 12 noon



esoluti on ID#	Field # ID.	Road	Intersection	Displacem ent (metres)	Side	Asset Type	Description	Time Limit (hours)	Cost	Hours Chargeable
1.128	164	Grey Street	Palmerston Road	118	RHS	Parking Meter	Single Space Meter	2hr time limits	\$1.50 Per Hour	Mon - Fri 8am - 5pm and Sat 9am - 12 noon
1.129	165	Grey Street	Palmerston Road	121	RHS	Parking Meter	Single Space Meter	2hr time limits	\$1.50 Per Hour	Mon - Fri 8am - 5pm and Sat 9am - 12 noon
1.130	166	Grey Street	Palmerston Road	125	RHS	Parking Meter	Single Space Meter	2hr time limits	\$1.50 Per Hour	Mon - Fri 8am - 5pm and Sat 9am - 12 noon
1.131	167	Grey Street	Palmerston Road	127	RHS	Parking Meter	Single Space Meter	2hr time limits	\$1.50 Per Hour	Mon - Fri 8am - 5pm and Sat 9am - 12 noon
1.132	168	Grey Street	Palmerston Road	130	RHS	Parking Meter	Single Space Meter	2hr time limits	\$1.50 Per Hour	Mon - Fri 8am - 5pm and Sat 9am - 12 noon
1.133	169	Grey Street	Palmerston Road	133	RHS	Parking Meter	Single Space Meter	2hr time limits	\$1.50 Per Hour	Mon - Fri 8am - 5pm and Sat 9am - 12 noon
1.134	170	Grey Street	Palmerston Road	136	RHS	Parking Meter	Single Space Meter	2hr time limits	\$1.50 Per Hour	Mon - Fri 8am - 5pm and Sat 9am - 12 noon
1.135	171	Grey Street	Palmerston Road	140	RHS	Parking Meter	Single Space Meter	2hr time limits	\$1.50 Per Hour	Mon - Fri 8am - 5pm and Sat 9am - 12 noon
1.136	589	Grey Street	Palmerston Road	69	LHS	Parking Meter	Single Space Meter	2hr time limits	\$1.50 Per Hour	Mon - Fri 8am - 5pm and Sat 9am - 12 noon
1.137	590	Grey Street	Palmerston Road	66	LHS	Parking Meter	Single Space Meter	2hr time limits	\$1.50 Per Hour	Mon - Fri 8am - 5pm and Sat 9am - 12 noon
1.138	591	Grey Street	Palmerston Road	63	LHS	Parking Meter	Single Space Meter	2hr time limits	\$1.50 Per Hour	Mon - Fri 8am - 5pm and Sat 9am - 12 noon
1.139	592	Grey Street	Palmerston Road	60	LHS	Parking Meter	Single Space Meter	2hr time limits	\$1.50 Per Hour	Mon - Fri 8am - 5pm and Sat 9am - 12 noon
1.140	593	Grey Street	Palmerston Road	57	LHS	Parking Meter	Single Space Meter	2hr time limits	\$1.50 Per Hour	Mon - Fri 8am - 5pm and Sat 9am - 12 noon
1.141	594	Grey Street	Palmerston Road	54	LHS	Parking Meter	Single Space Meter	2hr time limits	\$1.50 Per Hour	Mon - Fri 8am - 5pm and Sat 9am - 12 noon
1.142	595	Grey Street	Palmerston Road	51	LHS	Parking Meter	Single Space Meter	2hr time limits	\$1.50 Per Hour	Mon - Fri 8am - 5pm and Sat 9am - 12 noon
1.143	596	Grey Street	Palmerston Road	48	LHS	Parking Meter	Single Space Meter	2hr time limits	\$1.50 Per Hour	Mon - Fri 8am - 5pm and Sat 9am - 12 noon
1.143	590	Grey Street	Palmerston Road	40	LHS	Parking Meter	Single Space Meter	2hr time limits	\$1.50 Per Hour	Mon - Fri 8am - 5pm and Sat 9am - 12 noon
1.144	598	Grey Street	Palmerston Road	43	LHS	Parking Meter	Single Space Meter	2hr time limits	\$1.50 Per Hour	Mon - Fri 8am - 5pm and Sat 9am - 12 noon
1.145	598	Grey Street	Palmerston Road	39	LHS	-		2hr time limits	\$1.50 Per Hour	Mon - Fri 8am - 5pm and Sat 9am - 12 noon
		,				Parking Meter	Single Space Meter			•
1.147	600	Grey Street	Palmerston Road	36	LHS	Parking Meter	Single Space Meter	2hr time limits	\$1.50 Per Hour	Mon - Fri 8am - 5pm and Sat 9am - 12 noon
1.148	216	Hardy Lane	Bright Street	43	RHS	Parking Meter	Single Space Meter	2hr time limits	\$2 Per Hour	Mon - Fri 8am - 5pm and Sat 9am - 12 noon
1.149	217	Hardy Lane	Bright Street	43	RHS	Parking Meter	Single Space Meter	2hr time limits	\$2 Per Hour	Mon - Fri 8am - 5pm and Sat 9am - 12 noon
1.150	218	Hardy Lane	Bright Street	32	RHS	Parking Meter	Single Space Meter	2hr time limits	\$2 Per Hour	Mon - Fri 8am - 5pm and Sat 9am - 12 noon
1.151	219	Hardy Lane	Bright Street	32	RHS	Parking Meter	Single Space Meter	2hr time limits	\$2 Per Hour	Mon - Fri 8am - 5pm and Sat 9am - 12 noon
1.152	220	Hardy Lane	Bright Street	19	RHS	Parking Meter	Single Space Meter	2hr time limits	\$2 Per Hour	Mon - Fri 8am - 5pm and Sat 9am - 12 noon
1.153	221	Hardy Lane	Bright Street	7	RHS	Parking Meter	Single Space Meter	2hr time limits	\$2 Per Hour	Mon - Fri 8am - 5pm and Sat 9am - 12 noon
1.154	53	Lowe Street	Gladstone Road	20	RHS	Parking Meter	Single Space Meter	2hr time limits	\$1.50 Per Hour	Mon - Fri 8am - 5pm and Sat 9am - 12 noon
1.155	54	Lowe Street	Gladstone Road	20	RHS	Parking Meter	Single Space Meter	2hr time limits	\$1.50 Per Hour	Mon - Fri 8am - 5pm and Sat 9am - 12 noon
1.156	55	Lowe Street	Gladstone Road	35	RHS	Parking Meter	Single Space Meter	2hr time limits	\$1.50 Per Hour	Mon - Fri 8am - 5pm and Sat 9am - 12 noon
1.157	56	Lowe Street	Gladstone Road	35	RHS	Parking Meter	Single Space Meter	2hr time limits	\$1.50 Per Hour	Mon - Fri 8am - 5pm and Sat 9am - 12 noon
1.158	57	Lowe Street	Gladstone Road	48	RHS	Parking Meter	Single Space Meter	2hr time limits	\$1.50 Per Hour	Mon - Fri 8am - 5pm and Sat 9am - 12 noon
1.159	58	Lowe Street	Gladstone Road	48	RHS	Parking Meter	Single Space Meter	2hr time limits	\$1.50 Per Hour	Mon - Fri 8am - 5pm and Sat 9am - 12 noon
1.160	59	Lowe Street	Gladstone Road	67	RHS	Parking Meter	Single Space Meter	2hr time limits	\$1.50 Per Hour	Mon - Fri 8am - 5pm and Sat 9am - 12 noon
1.161	60	Lowe Street	Gladstone Road	67	RHS	Parking Meter	Single Space Meter	2hr time limits	\$1.50 Per Hour	Mon - Fri 8am - 5pm and Sat 9am - 12 noon
1.162	61	Lowe Street	Gladstone Road	74	RHS	Parking Meter	Single Space Meter	2hr time limits	\$1.50 Per Hour	Mon - Fri 8am - 5pm and Sat 9am - 12 noon
1.163	62	Lowe Street	Gladstone Road	85	RHS	Parking Meter	Single Space Meter	2hr time limits	\$1.50 Per Hour	Mon - Fri 8am - 5pm and Sat 9am - 12 noon
1.164	63	Lowe Street	Gladstone Road	85	RHS	Parking Meter	Single Space Meter	2hr time limits	\$1.50 Per Hour	Mon - Fri 8am - 5pm and Sat 9am - 12 noon
1.165	64	Lowe Street	Gladstone Road	95	RHS	Parking Meter	Single Space Meter	2hr time limits	\$1.50 Per Hour	Mon - Fri 8am - 5pm and Sat 9am - 12 noon
1.166	65	Lowe Street	Gladstone Road	95	RHS	Parking Meter	Single Space Meter	2hr time limits	\$1.50 Per Hour	Mon - Fri 8am - 5pm and Sat 9am - 12 noon
1.167	66	Lowe Street	Gladstone Road	115	RHS	Parking Meter	Single Space Meter	2hr time limits	\$1.50 Per Hour	Mon - Fri 8am - 5pm and Sat 9am - 12 noon
1.168	67	Lowe Street	Gladstone Road	115	RHS	Parking Meter	Single Space Meter	2hr time limits	\$1.50 Per Hour	Mon - Fri 8am - 5pm and Sat 9am - 12 noon
1.169	68	Lowe Street	Gladstone Road	126	RHS	Parking Meter	Single Space Meter	2hr time limits	\$1.50 Per Hour	Mon - Fri 8am - 5pm and Sat 9am - 12 noon
1.170	69	Lowe Street	Gladstone Road	126	RHS	Parking Meter	Single Space Meter	2hr time limits	\$1.50 Per Hour	Mon - Fri 8am - 5pm and Sat 9am - 12 noon
1.171	70	Lowe Street	Gladstone Road	130	LHS	Parking Meter	Single Space Meter	2hr time limits	\$1.50 Per Hour	Mon - Fri 8am - 5pm and Sat 9am - 12 noon
1.172	70	Lowe Street	Gladstone Road	100	LHS	Parking Meter	Single Space Meter	2hr time limits	\$1.50 Per Hour	Mon - Fri 8am - 5pm and Sat 9am - 12 noon
1.172	72	Lowe Street	Gladstone Road	121	LHS	Parking Meter	Single Space Meter	2hr time limits	\$1.50 Per Hour	Mon - Fri 8am - 5pm and Sat 9am - 12 noon
1.173	72	Lowe Street	Gladstone Road	109	LHS	Parking Meter	Single Space Meter	2hr time limits	\$1.50 Per Hour	Mon - Fri 8am - 5pm and Sat 9am - 12 noon
1.1/4	10	LOWE OUEEL	Glausione Road	1 103	LI 10		Oligie Opace Melei			mon - i n ban - opin and bat sam - iz 1001



Α	B	С	D	E	F	G	Н	1	J	K
Resoluti on ID#	Field # ID.	Road	Intersection	Displacem ent (metres)	Side	Asset Type	Description	Time Limit (hours)	Cost	Hours Chargeable
1.176	75	Lowe Street	Gladstone Road	95	LHS	Parking Meter	Single Space Meter	2hr time limits	\$1.50 Per Hour	Mon - Fri 8am - 5pm and Sat 9am - 12 noon
1.177	76	Lowe Street	Gladstone Road	84	LHS	Parking Meter	Single Space Meter	2hr time limits	\$1.50 Per Hour	Mon - Fri 8am - 5pm and Sat 9am - 12 noon
1.178	76A	Lowe Street	Gladstone Road	65	LHS	Parking Meter	Single Space Meter	2hr time limits	\$1.50 Per Hour	Mon - Fri 8am - 5pm and Sat 9am - 12 noon
1.179	77	Lowe Street	Gladstone Road	65	LHS	Parking Meter	Single Space Meter	2hr time limits	\$1.50 Per Hour	Mon - Fri 8am - 5pm and Sat 9am - 12 noon
1.180	78	Lowe Street	Gladstone Road	52	LHS	Parking Meter	Single Space Meter	2hr time limits	\$1.50 Per Hour	Mon - Fri 8am - 5pm and Sat 9am - 12 noon
1.181	79	Lowe Street	Gladstone Road	42	LHS	Parking Meter	Single Space Meter	2hr time limits	\$1.50 Per Hour	Mon - Fri 8am - 5pm and Sat 9am - 12 noon
1.182	80	Lowe Street	Gladstone Road	42	LHS	Parking Meter	Single Space Meter	2hr time limits	\$1.50 Per Hour	Mon - Fri 8am - 5pm and Sat 9am - 12 noon
1.183	81	Lowe Street	Gladstone Road	20	LHS	Parking Meter	Single Space Meter	2hr time limits	\$1.50 Per Hour	Mon - Fri 8am - 5pm and Sat 9am - 12 noon
1.184	82	Lowe Street	Gladstone Road	20	LHS	Parking Meter	Single Space Meter	2hr time limits	\$1.50 Per Hour	Mon - Fri 8am - 5pm and Sat 9am - 12 noon
1.185	84	Lowe Street	Reads Quay	79	LHS	-	Single Space Meter	2hr time limits	\$1.50 Per Hour	Mon - Fri 8am - 5pm and Sat 9am - 12 noon
			,	68		Parking Meter	• •			-
1.186	85	Lowe Street	Reads Quay		LHS	Parking Meter	Single Space Meter	2hr time limits	\$1.50 Per Hour	Mon - Fri 8am - 5pm and Sat 9am - 12 noon
1.187	86	Lowe Street	Reads Quay	68	LHS	Parking Meter	Single Space Meter	2hr time limits	\$1.50 Per Hour	Mon - Fri 8am - 5pm and Sat 9am - 12 noon
1.188	87	Lowe Street	Reads Quay	53	LHS	Parking Meter	Single Space Meter	2hr time limits	\$1.50 Per Hour	Mon - Fri 8am - 5pm and Sat 9am - 12 noon
1.189	88	Lowe Street	Reads Quay	53	LHS	Parking Meter	Single Space Meter	2hr time limits	\$1.50 Per Hour	Mon - Fri 8am - 5pm and Sat 9am - 12 noon
1.190	89	Lowe Street	Reads Quay	41	LHS	Parking Meter	Single Space Meter	2hr time limits	\$1.50 Per Hour	Mon - Fri 8am - 5pm and Sat 9am - 12 noon
1.191	90	Lowe Street	Reads Quay	41	LHS	Parking Meter	Single Space Meter	2hr time limits	\$1.50 Per Hour	Mon - Fri 8am - 5pm and Sat 9am - 12 noon
1.192	91	Lowe Street	Reads Quay	27	LHS	Parking Meter	Single Space Meter	2hr time limits	\$1.50 Per Hour	Mon - Fri 8am - 5pm and Sat 9am - 12 noon
1.193	92	Lowe Street	Reads Quay	27	LHS	Parking Meter	Single Space Meter	2hr time limits	\$1.50 Per Hour	Mon - Fri 8am - 5pm and Sat 9am - 12 noon
1.194	93	Lowe Street	Reads Quay	14	LHS	Parking Meter	Single Space Meter	2hr time limits	\$1.50 Per Hour	Mon - Fri 8am - 5pm and Sat 9am - 12 noon
1.195	94	Lowe Street	Reads Quay	14	LHS	Parking Meter	Single Space Meter	2hr time limits	\$1.50 Per Hour	Mon - Fri 8am - 5pm and Sat 9am - 12 noon
1.196	106	Lowe Street	Reads Quay	11	RHS	Parking Meter	Single Space Meter	2hr time limits	\$1.50 Per Hour	Mon - Fri 8am - 5pm and Sat 9am - 12 noon
1.197	107	Lowe Street	Reads Quay	11	RHS	Parking Meter	Single Space Meter	2hr time limits	\$1.50 Per Hour	Mon - Fri 8am - 5pm and Sat 9am - 12 noon
1.198	108	Lowe Street	Reads Quay	25	RHS	Parking Meter	Single Space Meter	2hr time limits	\$1.50 Per Hour	Mon - Fri 8am - 5pm and Sat 9am - 12 noon
1.199	109	Lowe Street	Reads Quay	25	RHS	Parking Meter	Single Space Meter	2hr time limits	\$1.50 Per Hour	Mon - Fri 8am - 5pm and Sat 9am - 12 noon
1.200	110	Lowe Street	Reads Quay	50	RHS	Parking Meter	Single Space Meter	2hr time limits	\$1.50 Per Hour	Mon - Fri 8am - 5pm and Sat 9am - 12 noon
1.201	111	Lowe Street	Reads Quay	50	RHS	Parking Meter	Single Space Meter	2hr time limits	\$1.50 Per Hour	Mon - Fri 8am - 5pm and Sat 9am - 12 noon
1.202	112	Lowe Street	Reads Quay	63	RHS	Parking Meter	Single Space Meter	2hr time limits	\$1.50 Per Hour	Mon - Fri 8am - 5pm and Sat 9am - 12 noon
1.203	113	Lowe Street	Reads Quay	63	RHS	Parking Meter	Single Space Meter	2hr time limits	\$1.50 Per Hour	Mon - Fri 8am - 5pm and Sat 9am - 12 noon
1.204	114	Lowe Street	Reads Quay	71	RHS	Parking Meter	Single Space Meter	2hr time limits	\$1.50 Per Hour	Mon - Fri 8am - 5pm and Sat 9am - 12 noon
1.205	601	Palmerston Road	Bright Street	96	LHS	Parking Meter	Single Space Meter	2hr time limits	\$1.50 Per Hour	Mon - Fri 8am - 5pm and Sat 9am - 12 noon
1.206	602	Palmerston Road	Bright Street	96	LHS	Parking Meter	Single Space Meter	2hr time limits	\$1.50 Per Hour	Mon - Fri 8am - 5pm and Sat 9am - 12 noon
1.207	603	Palmerston Road	Bright Street	75	LHS	Parking Meter	Single Space Meter	2hr time limits	\$1.50 Per Hour	Mon - Fri 8am - 5pm and Sat 9am - 12 noon
1.208	604	Palmerston Road	Bright Street	64	LHS	Parking Meter	Single Space Meter	2hr time limits	\$1.50 Per Hour	Mon - Fri 8am - 5pm and Sat 9am - 12 noon
1.209	605	Palmerston Road	Bright Street	64	LHS	Parking Meter	Single Space Meter	2hr time limits	\$1.50 Per Hour	Mon - Fri 8am - 5pm and Sat 9am - 12 noon
1.210	606	Palmerston Road	Bright Street	31	LHS	Parking Meter	Single Space Meter	2hr time limits	\$1.50 Per Hour	Mon - Fri 8am - 5pm and Sat 9am - 12 noon
1.211	607	Palmerston Road	Bright Street	31	LHS	Parking Meter	Single Space Meter	2hr time limits	\$1.50 Per Hour	Mon - Fri 8am - 5pm and Sat 9am - 12 noon
1.212	607A	Palmerston Road	Bright Street	22	LHS	Parking Meter	Single Space Meter	2hr time limits	\$1.50 Per Hour	Mon - Fri 8am - 5pm and Sat 9am - 12 noon
1.212	608	Palmerston Road	Peel Street	85	LHS	-	Single Space Meter		\$1.50 Per Hour	Mon - Fri 8am - 5pm and Sat 9am - 12 noon
1.213			Peel Street	85		Parking Meter	• ·	2hr time limits 2hr time limits	-	Mon - Fri 8am - 5pm and Sat 9am - 12 noon Mon - Fri 8am - 5pm and Sat 9am - 12 noon
	609	Palmerston Road			LHS	Parking Meter	Single Space Meter		\$1.50 Per Hour	-
1.215	610	Palmerston Road	Peel Street	71	LHS	Parking Meter	Single Space Meter	2hr time limits	\$1.50 Per Hour	Mon - Fri 8am - 5pm and Sat 9am - 12 noon
1.216	611	Palmerston Road	Peel Street	71	LHS	Parking Meter	Single Space Meter	2hr time limits	\$1.50 Per Hour	Mon - Fri 8am - 5pm and Sat 9am - 12 noon
1.217	612	Palmerston Road	Peel Street	59	LHS	Parking Meter	Single Space Meter	2hr time limits	\$1.50 Per Hour	Mon - Fri 8am - 5pm and Sat 9am - 12 noon
1.218	613	Palmerston Road	Peel Street	59	LHS	Parking Meter	Single Space Meter	2hr time limits	\$1.50 Per Hour	Mon - Fri 8am - 5pm and Sat 9am - 12 noon
1.219	614	Palmerston Road	Peel Street	46	LHS	Parking Meter	Single Space Meter	2hr time limits	\$1.50 Per Hour	Mon - Fri 8am - 5pm and Sat 9am - 12 noon
1.220	615	Palmerston Road	Peel Street	46	LHS	Parking Meter	Single Space Meter	2hr time limits	\$1.50 Per Hour	Mon - Fri 8am - 5pm and Sat 9am - 12 noon
1.221	616	Palmerston Road	Peel Street	28	LHS	Parking Meter	Single Space Meter	2hr time limits	\$1.50 Per Hour	Mon - Fri 8am - 5pm and Sat 9am - 12 noon
1.222	617	Palmerston Road	Peel Street	28	LHS	Parking Meter	Single Space Meter	2hr time limits	\$1.50 Per Hour	Mon - Fri 8am - 5pm and Sat 9am - 12 noon
1.223	618	Palmerston Road	Peel Street	14	LHS	Parking Meter	Single Space Meter	2hr time limits	\$1.50 Per Hour	Mon - Fri 8am - 5pm and Sat 9am - 12 noon



Α	В	C	D	E	F	G	н		JJ	К
Resoluti on ID#	Field # ID.	Road	Intersection	Displacem ent (metres)	Side	Asset Type	Description	Time Limit (hours)	Cost	Hours Chargeable
1.224	619	Palmerston Road	Peel Street	14	LHS	Parking Meter	Single Space Meter	2hr time limits	\$1.50 Per Hour	Mon - Fri 8am - 5pm and Sat 9am - 12 noon
1.225	51	Peel Street	Gladstone Road	83	LHS	Parking Meter	Single Space Meter	2hr time limits	\$2 Per Hour	Mon - Fri 8am - 5pm and Sat 9am - 12 noon
1.226	116	Peel Street	Palmerston Road	91	RHS	Parking Meter	Single Space Meter	2hr time limits	\$2 Per Hour	Mon - Fri 8am - 5pm and Sat 9am - 12 noon
1.227	200	Reads Quay	Gladstone Road	149	LHS	Parking Meter	Single Space Meter	8 Hour Time Limit	\$2 Per Hour	Mon - Fri 8am - 5pm and Sat 9am - 12 noon
1.228	201	Reads Quay	Gladstone Road	149	LHS	Parking Meter	Single Space Meter	8 Hour Time Limit	\$2 Per Hour	Mon - Fri 8am - 5pm and Sat 9am - 12 noon
1.229	202	Reads Quay	Gladstone Road	137	LHS	Parking Meter	Single Space Meter	8 Hour Time Limit	\$2 Per Hour	Mon - Fri 8am - 5pm and Sat 9am - 12 noon
1.230	203	Reads Quay	Gladstone Road	137	LHS	Parking Meter	Single Space Meter	8 Hour Time Limit	\$2 Per Hour	Mon - Fri 8am - 5pm and Sat 9am - 12 noon
1.231	204	Reads Quay	Gladstone Road	125	LHS	Parking Meter	Single Space Meter	8 Hour Time Limit	\$2 Per Hour	Mon - Fri 8am - 5pm and Sat 9am - 12 noon
1.232	205	Reads Quay	Gladstone Road	125	LHS	Parking Meter	Single Space Meter	8 Hour Time Limit	\$2 Per Hour	Mon - Fri 8am - 5pm and Sat 9am - 12 noon
1.233	206	Reads Quay	Gladstone Road	113	LHS	Parking Meter	Single Space Meter	8 Hour Time Limit	\$2 Per Hour	Mon - Fri 8am - 5pm and Sat 9am - 12 noon
1.234	207	Reads Quay	Gladstone Road	113	LHS	Parking Meter	Single Space Meter	8 Hour Time Limit	\$2 Per Hour	Mon - Fri 8am - 5pm and Sat 9am - 12 noon
1.235	208	Reads Quay	Gladstone Road	88	LHS	Parking Meter	Single Space Meter	8 Hour Time Limit	\$2 Per Hour	Mon - Fri 8am - 5pm and Sat 9am - 12 noon
1.236	209	Reads Quay	Gladstone Road	78	LHS	Parking Meter	Single Space Meter	8 Hour Time Limit	\$2 Per Hour	Mon - Fri 8am - 5pm and Sat 9am - 12 noon
1.237	210	Reads Quay	Gladstone Road	78	LHS	Parking Meter	Single Space Meter	8 Hour Time Limit	\$2 Per Hour	Mon - Fri 8am - 5pm and Sat 9am - 12 noon
1.238	211	Reads Quay	Gladstone Road	50	LHS	Parking Meter	Single Space Meter	8 Hour Time Limit	\$2 Per Hour	Mon - Fri 8am - 5pm and Sat 9am - 12 noon
1.239	212	Reads Quay	Gladstone Road	50	LHS	Parking Meter	Single Space Meter	8 Hour Time Limit	\$2 Per Hour	Mon - Fri 8am - 5pm and Sat 9am - 12 noon
1.240	213	Reads Quay	Gladstone Road	34	LHS	Parking Meter	Single Space Meter	8 Hour Time Limit	\$2 Per Hour	Mon - Fri 8am - 5pm and Sat 9am - 12 noon
1.241	214	Reads Quay	Gladstone Road	34	LHS	Parking Meter	Single Space Meter	8 Hour Time Limit	\$2 Per Hour	Mon - Fri 8am - 5pm and Sat 9am - 12 noon
1.242	215	Reads Quay	Gladstone Road	27	LHS	Parking Meter	Single Space Meter	8 Hour Time Limit	\$2 Per Hour	Mon - Fri 8am - 5pm and Sat 9am - 12 noon
1.243	673	Reads Quay	Gladstone Road	14	LHS	Parking Meter	Single Space Meter	8 Hour Time Limit	\$2 Per Hour	Mon - Fri 8am - 5pm and Sat 9am - 12 noon
1.244	674	Reads Quay	Gladstone Road	25	LHS	Parking Meter	Single Space Meter	8 Hour Time Limit	\$2 Per Hour	Mon - Fri 8am - 5pm and Sat 9am - 12 noon
1.245	675	Reads Quay	Gladstone Road	25	LHS	Parking Meter	Single Space Meter	8 Hour Time Limit	\$2 Per Hour	Mon - Fri 8am - 5pm and Sat 9am - 12 noon
1.246	676	Reads Quay	Gladstone Road	37	LHS	Parking Meter	Single Space Meter	8 Hour Time Limit	\$2 Per Hour	Mon - Fri 8am - 5pm and Sat 9am - 12 noon
1.247	677	Reads Quay	Gladstone Road	37	LHS	Parking Meter	Single Space Meter	8 Hour Time Limit	\$2 Per Hour	Mon - Fri 8am - 5pm and Sat 9am - 12 noon
1.248	678	Reads Quay	Gladstone Road	50	LHS	Parking Meter	Single Space Meter	8 Hour Time Limit	\$2 Per Hour	Mon - Fri 8am - 5pm and Sat 9am - 12 noon
1.249	679	Reads Quay	Gladstone Road	50	LHS	Parking Meter	Single Space Meter	8 Hour Time Limit	\$2 Per Hour	Mon - Fri 8am - 5pm and Sat 9am - 12 noon
1.250	680	Reads Quay	Gladstone Road	63	LHS	Parking Meter	Single Space Meter	8 Hour Time Limit	\$2 Per Hour	Mon - Fri 8am - 5pm and Sat 9am - 12 noon
1.251	681	Reads Quay	Gladstone Road	63	LHS	Parking Meter	Single Space Meter	8 Hour Time Limit	\$2 Per Hour	Mon - Fri 8am - 5pm and Sat 9am - 12 noon
1.252	682	Reads Quay	Gladstone Road	78	LHS	Parking Meter	Single Space Meter	8 Hour Time Limit		Mon - Fri 8am - 5pm and Sat 9am - 12 noon
1.253	683	Reads Quay	Gladstone Road	78	LHS	Parking Meter	Single Space Meter	8 Hour Time Limit	\$2 Per Hour	Mon - Fri 8am - 5pm and Sat 9am - 12 noon
1.254	684	Reads Quay	Gladstone Road	91	LHS	Parking Meter	Single Space Meter	8 Hour Time Limit	\$2 Per Hour	Mon - Fri 8am - 5pm and Sat 9am - 12 noon
1.255	685	Reads Quay	Gladstone Road	91	LHS	Parking Meter	Single Space Meter	8 Hour Time Limit	\$2 Per Hour	Mon - Fri 8am - 5pm and Sat 9am - 12 noon
1.256	686	Reads Quay	Gladstone Road	104	LHS	Parking Meter	Single Space Meter	8 Hour Time Limit	\$2 Per Hour	Mon - Fri 8am - 5pm and Sat 9am - 12 noon
1.257	687	Reads Quay	Gladstone Road	101	LHS	Parking Meter	Single Space Meter	8 Hour Time Limit	\$2 Per Hour	Mon - Fri 8am - 5pm and Sat 9am - 12 noon
1.258	688	Reads Quay	Gladstone Road	117	LHS	Parking Meter	Single Space Meter	8 Hour Time Limit	\$2 Per Hour	Mon - Fri 8am - 5pm and Sat 9am - 12 noon
1.259	689	Reads Quay	Gladstone Road	117	LHS	Parking Meter	Single Space Meter	8 Hour Time Limit	\$2 Per Hour	Mon - Fri 8am - 5pm and Sat 9am - 12 noon
1.260	690	Reads Quay	Gladstone Road	130	LHS	Parking Meter	Single Space Meter	8 Hour Time Limit	\$2 Per Hour	Mon - Fri 8am - 5pm and Sat 9am - 12 noon
1.261	691	Reads Quay	Gladstone Road	130	LHS	Parking Meter	Single Space Meter	8 Hour Time Limit	\$2 Per Hour	Mon - Fri 8am - 5pm and Sat 9am - 12 noon
1.262	692	Reads Quay	Gladstone Road	143	LHS	Parking Meter	Single Space Meter	8 Hour Time Limit	\$2 Per Hour	Mon - Fri 8am - 5pm and Sat 9am - 12 noon
1.263	693	Reads Quay	Gladstone Road	143	LHS	Parking Meter	Single Space Meter	8 Hour Time Limit	\$2 Per Hour	Mon - Fri 8am - 5pm and Sat 9am - 12 noon
1.264	694	Reads Quay	Gladstone Road	145	LHS	Parking Meter	Single Space Meter	8 Hour Time Limit	\$2 Per Hour	Mon - Fri 8am - 5pm and Sat 9am - 12 noon
1.265	695	Reads Quay	Gladstone Road	156	LHS	Parking Meter	Single Space Meter	8 Hour Time Limit	\$2 Per Hour	Mon - Fri 8am - 5pm and Sat 9am - 12 noon
1.266	95	Reads Quay		73	RHS	-	Single Space Meter			Mon - Fri 8am - 5pm and Sat 9am - 12 noon
1.200	95 96	Reads Quay Reads Quay	Lowe Street	62	RHS	Parking Meter Parking Meter	Single Space Meter	8 Hour Time Limit 8 Hour Time Limit	\$2 Per Hour \$2 Per Hour	Mon - Fri 8am - 5pm and Sat 9am - 12 noon Mon - Fri 8am - 5pm and Sat 9am - 12 noon
1.207	90 97	Reads Quay	Lowe Street	62	RHS	Parking Meter	Single Space Meter	8 Hour Time Limit	\$2 Per Hour \$2 Per Hour	Mon - Fri 8am - 5pm and Sat 9am - 12 noon
	97 98	,		62 49	RHS	-		8 Hour Time Limit	\$2 Per Hour \$2 Per Hour	•
1.269 1.270		Reads Quay	Lowe Street			Parking Meter	Single Space Meter		-	Mon - Fri 8am - 5pm and Sat 9am - 12 noon
12/0	99	Reads Quay	Lowe Street	49	RHS	Parking Meter	Single Space Meter	8 Hour Time Limit	\$2 Per Hour	Mon - Fri 8am - 5pm and Sat 9am - 12 noon



					oncerii			r clause 8 of t	he Traffic ai	nd parking bylaw 2021
A	В	C	D	E	F	G	Н	I	J	K
Resoluti on ID#	Field # ID.	Road	Intersection	Displacem ent (metres)	Side	Asset Type	Description	Time Limit (hours)	Cost	Hours Chargeable
1.272	101	Reads Quay	Lowe Street	37	RHS	Parking Meter	Single Space Meter	8 Hour Time Limit	\$2 Per Hour	Mon - Fri 8am - 5pm and Sat 9am - 12 noon
1.273	102	Reads Quay	Lowe Street	24	RHS	Parking Meter	Single Space Meter	8 Hour Time Limit	\$2 Per Hour	Mon - Fri 8am - 5pm and Sat 9am - 12 noon
1.274	103	Reads Quay	Lowe Street	24	RHS	Parking Meter	Single Space Meter	8 Hour Time Limit	\$2 Per Hour	Mon - Fri 8am - 5pm and Sat 9am - 12 noon
1.275	104	Reads Quay	Lowe Street	12	RHS	Parking Meter	Single Space Meter	8 Hour Time Limit	\$2 Per Hour	Mon - Fri 8am - 5pm and Sat 9am - 12 noon
1.276	105	Reads Quay	Lowe Street	12	RHS	Parking Meter	Single Space Meter	8 Hour Time Limit	\$2 Per Hour	Mon - Fri 8am - 5pm and Sat 9am - 12 noon
1.277		Bright Street	Palmerston Road	115	RHS	Parking Meter	Multi Space Registration Meter	2hr time limits	\$2 Per Hour	Mon - Fri 8am - 5pm and Sat 9am - 12 noon
1.278		Gladstone Road	Customhouse Street	43	LHS	Parking Meter	Multi Space Registration Meter	2hr time limits	\$2 Per Hour	Mon - Fri 8am - 5pm and Sat 9am - 12 noon
1.279		Gladstone Road	Customhouse Street	70	LHS	Parking Meter	Multi Space Registration Meter	2hr time limits	\$2 Per Hour	Mon - Fri 8am - 5pm and Sat 9am - 12 noon
1.280		Gladstone Road	Customhouse Street	71	RHS	Parking Meter	Multi Space Registration Meter	2hr time limits	\$2 Per Hour	Mon - Fri 8am - 5pm and Sat 9am - 12 noon
1.281		Gladstone Road	Lowe Street	24	LHS	Parking Meter	Multi Space Registration Meter	2hr time limits	\$2 Per Hour	Mon - Fri 8am - 5pm and Sat 9am - 12 noon
1.282		Gladstone Road	Lowe Street	74	LHS	Parking Meter	Multi Space Registration Meter	2hr time limits	\$2 Per Hour	Mon - Fri 8am - 5pm and Sat 9am - 12 noon
1.283		Gladstone Road	Lowe Street	27	RHS	Parking Meter	Multi Space Registration Meter	2hr time limits	\$2 Per Hour	Mon - Fri 8am - 5pm and Sat 9am - 12 noon
1.284		Gladstone Road	Lowe Street	75	RHS	Parking Meter	Multi Space Registration Meter	2hr time limits	\$2 Per Hour	Mon - Fri 8am - 5pm and Sat 9am - 12 noon
1.285		Gladstone Road	Peel Street	25	LHS	Parking Meter	Multi Space Registration Meter	2hr time limits	\$2 Per Hour	Mon - Fri 8am - 5pm and Sat 9am - 12 noon
1.286		Gladstone Road	Peel Street	90	LHS	Parking Meter	Multi Space Registration Meter	2hr time limits	\$2 Per Hour	Mon - Fri 8am - 5pm and Sat 9am - 12 noon
1.287		Gladstone Road	Peel Street	25	RHS	Parking Meter	Multi Space Registration Meter	2hr time limits	\$2 Per Hour	Mon - Fri 8am - 5pm and Sat 9am - 12 noon
1.288		Gladstone Road	Peel Street	87	RHS	Parking Meter	Multi Space Registration Meter	2hr time limits	\$2 Per Hour	Mon - Fri 8am - 5pm and Sat 9am - 12 noon
1.289		Gladstone Road	Derby Street	13	LHS	Parking Meter	Multi Space Registration Meter	2hr time limits	\$2 Per Hour	Mon - Fri 8am - 5pm and Sat 9am - 12 noon
1.290		Gladstone Road	Derby Street	68	LHS	Parking Meter	Multi Space Registration Meter	2hr time limits	\$2 Per Hour	Mon - Fri 8am - 5pm and Sat 9am - 12 noon
1.291		Gladstone Road	Derby Street	26	RHS	Parking Meter	Multi Space Registration Meter	2hr time limits	\$2 Per Hour	Mon - Fri 8am - 5pm and Sat 9am - 12 noon
1.292		Gladstone Road	Derby Street	75	RHS	Parking Meter	Multi Space Registration Meter	2hr time limits	\$2 Per Hour	Mon - Fri 8am - 5pm and Sat 9am - 12 noon
1.293		Gladstone Road	Grey Street	28	LHS	Parking Meter	Multi Space Registration Meter	2hr time limits	\$2 Per Hour	Mon - Fri 8am - 5pm and Sat 9am - 12 noon
1.294		Gladstone Road	Grey Street	72	LHS	Parking Meter	Multi Space Registration Meter	2hr time limits	\$2 Per Hour	Mon - Fri 8am - 5pm and Sat 9am - 12 noon
1.295		Gladstone Road	Grey Street	50	RHS	Parking Meter	Multi Space Registration Meter	2hr time limits	\$2 Per Hour	Mon - Fri 8am - 5pm and Sat 9am - 12 noon
1.296		Gladstone Road	Grey Street	74	RHS	Parking Meter	Multi Space Registration Meter	2hr time limits	\$2 Per Hour	Mon - Fri 8am - 5pm and Sat 9am - 12 noon
1.297		Grey Street	Palmerston Road	149	LHS	Parking Meter	Multi Space Registration Meter	2hr time limits	\$1.50 Per Hour	Mon - Fri 8am - 5pm and Sat 9am - 12 noon
1.298		Grey Street	Gladstone Road	23	LHS	Parking Meter	Multi Space Registration Meter	2hr time limits	\$1.50 Per Hour	Mon - Fri 8am - 5pm and Sat 9am - 12 noon
1.299		Grey Street	Gladstone Road	75	LHS	Parking Meter	Multi Space Registration Meter	2hr time limits	\$1.50 Per Hour	Mon - Fri 8am - 5pm and Sat 9am - 12 noon
1.300		Grey Street	Gladstone Road	46	RHS	Parking Meter	Multi Space Registration Meter	2hr time limits	\$1.50 Per Hour	Mon - Fri 8am - 5pm and Sat 9am - 12 noon
1.301		Grey Street	Gladstone Road	67	RHS	Parking Meter	Multi Space Registration Meter	2hr time limits	\$1.50 Per Hour	Mon - Fri 8am - 5pm and Sat 9am - 12 noon
1.302		Grey Street	Gladstone Road	112	RHS	Parking Meter	Multi Space Registration Meter	2hr time limits	\$1.50 Per Hour	Mon - Fri 8am - 5pm and Sat 9am - 12 noon
1.303		Grey-Bright carpark	Grey Street	60	RHS	Parking Meter	Multi Space Registration Meter	8 Hour Time Limit	\$2 Per Hour	Mon - Fri 8am - 5pm and Sat 9am - 12 noon
1.304		Library Car Park	Bright street	22	RHS	Parking Meter	Multi Space Registration Meter	2hr time limits	\$1.50 Per Hour	Mon - Fri 8am - 5pm and Sat 9am - 12 noon
1.305		Peel Street	Palmerston Road	17	LHS	Parking Meter	Multi Space Registration Meter	2hr time limits	\$2 Per Hour	Mon - Fri 8am - 5pm and Sat 9am - 12 noon
1.306		Peel Street	Palmerston Road	103	LHS	Parking Meter	Multi Space Registration Meter	2hr time limits	\$2 Per Hour	Mon - Fri 8am - 5pm and Sat 9am - 12 noon
1.307		Peel Street	Palmerston Road	21	RHS	Parking Meter	Multi Space Registration Meter	2hr time limits	\$2 Per Hour	Mon - Fri 8am - 5pm and Sat 9am - 12 noon
1.308		Peel Street	Palmerston Road	113	RHS	Parking Meter	Multi Space Registration Meter	2hr time limits	\$2 Per Hour	Mon - Fri 8am - 5pm and Sat 9am - 12 noon
1.309		Peel Street	Gladstone Road	32	LHS	Parking Meter	Multi Space Registration Meter	2hr time limits	\$2 Per Hour	Mon - Fri 8am - 5pm and Sat 9am - 12 noon
1.310		Peel Street	Gladstone Road	92	LHS	Parking Meter	Multi Space Registration Meter	2hr time limits	\$2 Per Hour	Mon - Fri 8am - 5pm and Sat 9am - 12 noon
1.311		Peel Street	Gladstone Road	20	RHS	Parking Meter	Multi Space Registration Meter	2hr time limits	\$2 Per Hour	Mon - Fri 8am - 5pm and Sat 9am - 12 noon
1.312		Peel Street	Gladstone Road	90	RHS	Parking Meter	Multi Space Registration Meter	2hr time limits	\$2 Per Hour	Mon - Fri 8am - 5pm and Sat 9am - 12 noon
1.313		Reads Quay	Peel Street	77	LHS	Parking Meter	Multi Space Registration Meter	8 Hour Time Limit	\$2 Per Hour	Mon - Fri 8am - 5pm and Sat 9am - 12 noon
1.314		Reads Quay	Peel Street	161	LHS	Parking Meter	Multi Space Registration Meter	8 Hour Time Limit	\$2 Per Hour	Mon - Fri 8am - 5pm and Sat 9am - 12 noon



The following resolutions are made under clause 8 of the Tairāwhiti Traffic and Parking Bylaw 2021 ("Bylaw").

A driver or person in charge of a vehicle must not stop, stand or park any vehicle in a Time Restricted Parking Area between the hours of 7:30am and 5pm, Monday to Friday and 7:30am to 12:30pm Saturdays, for a continuous period of time exceeding the Maximum Permitted Time specified in column D of table 2.

In this resolution, unless the context otherwise requires:

(a) terms have the same meaning as in the Bylaw,

(b) Time Restricted Parking Area means any area described in table 2 below, being a place on the road specified in column B, from the side road centreline or feature specified in column C, for the distance between the start and end points specified in column E and F respectively, on the side of the road indicated in column H.

All traffic control devices corresponding to these restrictions (such as marking and signs) are authorised for the purposes of the Land Transport (Traffic Devices) Rule 2004.

Α	В	С	D	Е	F	G	н	I
ResID#	Road	Intersection	Maximum time allowed (mins)	Start	End	Total	Side	Description
2.1	Esplanade	Wainui Road	5	174	188	14	LHS	Time restricted free parking
2.2	Innes Street	Solander Street	5	314	328	14	LHS	Time restricted free parking
2.3	Ballance Street	Ormond Road	10	8	17	9	LHS	Time restricted free parking
2.4	Carnarvon Street	Gladstone Road	10	12	30	18	LHS	Time restricted free parking
2.5	Chalmers Road	Childers Road	10	6	20	14	LHS	Time restricted free parking
2.6	Childers Road	Bright Street	10	19	52	33	LHS	Time restricted free parking
2.7	Childers Road	Collins Street	10	7	23	16	RHS	Time restricted free parking
2.8	Childers Road	Disraeli Street	10	181	248	67	RHS	Time restricted free parking
2.9	Customhouse Street	Childers Road	10	27	44	17	LHS	Time restricted free parking
2.10	Derby Street	Childers Road	10	67	78	11	LHS	Time restricted free parking
2.11	Gladstone Road	Clarence Street	10	153	187	34	LHS	Time restricted free parking
2.12	Gladstone Road	Cobden Street	10	185	203	18	LHS	Time restricted free parking
2.13	Gladstone Road	Collins Street	10	9	24	15	LHS	Time restricted free parking
2.14	Gladstone Road	Derby Street	10	184	202	18	RHS	Time restricted free parking
2.15	Gladstone Road	Desmond Road	10	10	22	12	LHS	Time restricted free parking
2.16	Gladstone Road	Roebuck Road	10	45	53	8	LHS	Time restricted free parking
2.17	Grey Street	Gladstone Road	10	108	120	12	LHS	Time restricted free parking
2.18	Grey Street	Palmerston Road	10	104	124	20	LHS	Time restricted free parking
2.19	Innes Street	Stanley Road	10	188	213	25	RHS	Time restricted free parking
2.20	Ormond Road	Ballance Street	10	8	16	8	RHS	Time restricted free parking
2.21	Ormond Road	MacLean Street	10	150	176	26	LHS	Time restricted free parking
2.22	Ormond Road	Winter Street	10	72	95	23	RHS	Time restricted free parking
2.23	Palmerston Road	Cobden Street	10	10	15	5	RHS	Time restricted free parking
2.24	Palmerston Road	Cobden Street	10	137	177	40	LHS	Time restricted free parking
2.25	Palmerston Road	Cobden Street	10	153	190	37	RHS	Time restricted free parking
2.26	Palmerston Road	Carnarvon Street	10	141	158	17	LHS	Time restricted free parking
2.27	Palmerston Road	Derby Street	10	19	107	88	RHS	Time restricted free parking
2.28	Palmerston Road	Derby Street	10	151	164	13	RHS	Time restricted free parking
2.29	Palmerston Road	Peel Street	10	46	70	24	RHS	Time restricted free parking
2.30	Parkinson Street	Solander Street	10	189	221	32	RHS	Time restricted free parking
2.31	Roebuck Road	Gladstone Road	10	44	53	9	LHS	Time restricted free parking
2.32	Roebuck Road	Gladstone Road	10	54	73	19	RHS	Time restricted free parking
2.33	Roebuck Road	Palmerston Road	10	120	138	18	RHS	Time restricted free parking
2.34	Stanley Road	Gladstone Road	10	12	24	12	LHS	Time restricted free parking
2.35	Stout Street	Mason Street	10	160	270	110	LHS	Time restricted free parking
2.36	Wainui Road (SH35)	Maki Street	10	12	210	12	LHS	Time restricted free parking
2.37	Potae Avenue	Lytton Road	10	8	24	16	RHS	Time restricted free parking
2.38	Gladstone Road	Cobden Street	15	189	201	10	RHS	Time restricted free parking

	Table 2 (c	ont): Resolution	is concer	ning 🛾	lime R	estric	ted Pa	arking in Gisborne City
Α	В	С	D	E	F	G	Н	I
ResID#	Road	Intersection	Maximum time allowed (mins)	Start	End	Total	Side	Description
2.39	Lytton Road	Ormond Road	15	80	108	28	RHS	Time restricted free parking
2.40	Stafford Street	Ormond Road	15	8	22	14	LHS	Time restricted free parking
2.41	Customhouse Street	Childers Road	30	111	142	31	RHS	Time restricted free parking
2.42	De Lautour Road	Owen Road	30	92	125	33	RHS	Time restricted free parking
2.43	Derby Street	Aberdeen Road	30	158	172	14	LHS	Time restricted free parking
2.44	Gladstone Road	Cobden Street	30	10	71	61	LHS	Time restricted free parking
2.45	Gladstone Road	Herbert Road	30	202	248	46	RHS	Time restricted free parking
2.46	Gladstone Road	Stanely Road	30	12	60	48	LHS	Time restricted free parking
2.47	Grey Street	Childers Road	30	69	89	20	LHS	Time restricted free parking
2.48	Grey Street	Kahutia Street	30	62	75	13	RHS	Time restricted free parking
2.49 2.50	Grey Street	Palmerston Road	30 30	13 11	37 17	24 6	LHS RHS	Time restricted free parking
2.50	Hardy Lane	Bright Street	30	6	39	33	LHS	Time restricted free parking Time restricted free parking
2.51	Peel Street Roebuck Road	Childers Road Gladstone Road	30	38	59	13	RHS	Time restricted free parking
2.52	Esplanade	Wainui Road (SH35)	30	210	220	10	LSH	Time restricted free parking
2.53	Carnarvon Street	Palmerston Road	60	11	50	39	RHS	Time restricted free parking
2.55	Carnarvon Street	Palmerston Road	60	58	146	88	LHS	Time restricted free parking
2.56	Childers Road	Reads Quay	60	6	45	39	RHS	Time restricted free parking
2.57	Childers Road	Reads Quay	60	17	65	48	LHS	Time restricted free parking
2.58	Childers Road	Customhouse Street	60	41	100	59	LHS	Time restricted free parking
2.59	Childers Road	Lowe Street	60	17	84	67	RHS	Time restricted free parking
2.60	Childers Road	Peel Street	60	23	89	66	LHS	Time restricted free parking
2.61	Childers Road	Bright Street	60	63	75	12	RHS	Time restricted free parking
2.62	Childers Road	Bright Street	61	11	65	54	LHS	Time restricted free parking
2.63	Childers Road	Grey Street	60	23	83	60	LHS	Time restricted free parking
2.64	Childers Road	Derby Street	60	30	40	10	LHS	Time restricted free parking
2.65	Childers Road	Cobden Street	60	69	114	45	LHS	Time restricted free parking
2.66	Childers Road	Titoki Street	60	9	98	89	RHS	Time restricted free parking
2.67	Cobden Street	Aberdeen Road	60	194	222	28	LHS	Time restricted free parking
2.68	Cobden Street	Palmerston Road	60	18	37	19	RHS	Time restricted free parking
2.69	Cobden Street	Palmerston Road	60	133	149	16	LHS	
2.09								Time restricted free parking
	Cobden Street	Gladstone Road	60	41	57	16	RHS	Time restricted free parking
2.71	Derby Street	Palmerston Road	60	17	71	54	LHS	Time restricted free parking
2.72	Derby Street	Gladstone Road	60	79	99	20	RHS	Time restricted free parking
2.73	Derby Street	Gladstone Road	60	96	114	18	LHS	Time restricted free parking
2.74	Derby Street	Aberdeen Road	60	127	148	21	RHS	Time restricted free parking
2.75	Disraeli Street	Gladstone Road	60	65	86	21	RHS	Time restricted free parking
2.76	Fitzherbert Street	Ormond Road	60	20	93	73	LHS	Time restricted free parking
2.77	Fitzherbert Street	Railway Lane	60	27	37	10	RHS	Time restricted free parking
2.78	Gladstone Road	Derby Street	60	158	202	44	LHS	Time restricted free parking
2.79	Gladstone Road	Derby Street	60	118	185	67	RHS	Time restricted free parking
2.80	Gladstone Road	Cobden Street	60	15	178	163	RHS	Time restricted free parking
2.81	Gladstone Road	Cobden Street	60	80	185	105	LHS	Time restricted free parking
2.82	Gladstone Road	Carnarvon Street	60	10	97	87	LHS	Time restricted free parking
2.83	Gladstone Road	Carnarvon Street	60	14	198	184	RHS	Time restricted free parking
2.84	Gladstone Road	Disraeli Street	60	90	201	111	RHS	Time restricted free parking
2.85	Grey Street	Taruheru River	60	7	12	5	LHS	Time restricted free parking
2.86	Grey Street	Childers Road	60	19	38	19	RHS	Time restricted free parking
2.87	Grey Street	Childers Road	60	19	38	19	LHS	
								Time restricted free parking
2.88	Lytton Road Palmerston Road	Titoki Street Peel Street	60 60	119 76	145	26 22	LHS	Time restricted free parking Time restricted free parking
2.89					98	11	RHS	

Α	В	С	D	E	F	G	н	I
ResID#	Road	Intersection	Maximum time allowed (mins)	Start	End	Total	Side	Description
2.91	Palmerston Road	Grey Street	60	9	83	74	LHS	Time restricted free parking
2.92	Palmerston Road	Derby Street	60	147	159	12	RHS	Time restricted free parking
2.93	Palmerston Road	Derby Street	60	183	200	17	RHS	Time restricted free parking
2.94	Palmerston Road	Carnarvon Street	60	10	137	127	LHS	Time restricted free parking
2.95	Palmerston Road	Carnarvon Street	60	179	200	21	LHS	Time restricted free parking
2.96	Palmerston Road	Carnarvon Street	60	17	150	133	RHS	Time restricted free parking
2.97	Palmerston Road	Disraeli Street	60	10	61	51	LHS	Time restricted free parking
2.98	Parkinson Street	Solander Street	60	278	297	19	LHS	Time restricted free parking
2.99	Parkinson Street	Tupaea Street	60	24	40	16	RHS	Time restricted free parking
2.100	Stout Street	Fitzherbert Street	60	70	140	70	LHS	Time restricted free parking
2.101	Bright Street	Taruheru River	120			0	end	Time restricted free parking
2.102	Customhouse Street	Childers Road	120	22	63	41	RHS	Time restricted free parking
2.103	Derby Street	Palmerston Road	120	22	120	98	RHS	Time restricted free parking
2.104	Fitzherbert Street	Ormond Road	120	100	144	44	LHS	Time restricted free parking
2.105	Lowe Street	Childers Road	120	50	82	32	RHS	Time restricted free parking
2.106	Palmerston Road	Derby Street	120	22	201	179	LHS	Time restricted free parking
2.107	Potae Avenue	Lytton Road	120	11	57	46	LHS	Time restricted free parking
2.108	Esplanade	Wainui Road	120	74	211	137	RHS	Time restricted free parking
2.109	Esplanade	Wainui Road	120	33	172	139	LHS	Time restricted free parking
2.110	Esplanade	Wainui Road	120	244	259	15	LHS	Time restricted free parking
2.111	Gladstone Road	Customhouse Street	120	26	596	570	LHS	P120 Pay Zone Unless otherwise indicated by line marking and signage
2.112	Gladstone Road	Customhouse Street	120	43	596	553	RHS	P120 Pay Zone Unless otherwise indicated by line marking and signage
2.113	Peel Street	Palmerston Road	120	18	273	255	LHS	P120 Pay Zone Unless otherwise indicated by line marking and signage
2.114	Peel Street	Palmerston Road	120	29	283	254	RHS	P120 Pay Zone Unless otherwise indicated by line marking and signage
2.115	Grey Street	Palmerston Road	120	110	298	188	LHS	P120 Pay Zone Unless otherwise indicated by line marking and signage
2.116	Grey Street	Gladstone Road	120	8	123	115	RHS	P120 Pay Zone Unless otherwise indicated by line marking and signage
2.117	Customhouse Street	Gladstone Road	180	35	51	16	LHS	Time restricted free parking
2.118	Customhouse Street	Gladstone Road	180	79	111	32	LHS	Time restricted free parking

The following resolution is made under clause 8 of the Tairāwhiti Traffic and Parking Bylaw 2021 ("Bylaw"). The stopping, standing or parking of any vehicle in a No Stopping Area is prohibited.

A No Stopping Area means any area described in table 3 below, being a place on the road specified in column B, from the side road centreline or feature specified in column C, for the distance between the start and end points specified in column D and E respectively, on the side of the road indicated in column H. As indicated on the network by broken yellow 'no stopping lines'

All traffic control devices corresponding to these restrictions (such as marking and signs) are authorised for the purposes of the Land Transport (Traffic Devices) Rule 2004.

Table 3: Resolutions concerning stopping, standing and parking under clause 7 of the Traffic and ParkingBylaw 2021

		Colun			<u> </u>	
Α	В	C	D	E	F	G
Res ID#	Road	Intersection	Start	End	Total	Side
3.1	Aerodrome Road	Chalmers Road	93	211	118	LHS
3.2	Aerodrome Road	Chalmers Road	93	211	118	RHS
3.3	Albert Street	Gladstone Road	0	15	15	Both
3.4	Aldred Street	Endcliffe Road	0	8	8	Both
3.5	Anita Grove	Nelson Road	0	10	10	Both
3.6	Anzac Street	Roebuck Road	101	120	19	RHS
3.7	Atkinson Street	Stout Street	0	10	10	Both
3.8	Awapuni Road	Banks Street	0	368	368	RHS
3.9	Awapuni Road	Customhouse Street	0	37	37	Both
3.10	Awapuni Road	Grey Street	67	115	48	LHS
3.11	Awapuni Road	Grey Street	204	224	20	RHS
3.12	Awapuni Road	Grey Street	271	276	5	RHS
3.13	Awapuni Road	Roberts Road	313	385	72	Both
3.14	Awapuni Road	Beacon Street	409	426	17	RSH
3.15	Awapuni Road	Beacon Street	409	434	25	LSH
3.16	Awapuni Road	Stanley Road	50	148	98	LHS
3.17	Ballance Street	Ormond Road	6	15	9	RHS
3.18	Ballance Street	Railway Lane	50	58	8	LHS
3.19	Beacon Street	Awapuni Road	45	63	18	Both
3.20	Bright Street	River	6	16	10	RHS
3.21	Bright Street	River	6	11	5	LHS
3.22	Bright Street	River	48	60	12	LHS
3.22	Bright Street	Childers Road	0	55	55	LHS
3.23	Bright Street	Childers Road	0	24	24	All
3.24	Bright Street	River	83	95	12	Both
3.25	Campion Road	Elsdon Best Street	33	46	13	End
3.26	Campion Road	No exit	0	16	16	End
3.27	Carnarvan Street	Palmerston Road	0	14	14	All
3.28	Carnarvan Street	Gladstone Road	0	14	14	All
3.29	Carnarvan Street	Anzac Street	0	19	19	LHS
3.30	Carnarvon Street	Gladstone Road	47	66	19	RHS
3.31	Carnarvon Street	Gladstone Road	78	102	24	RHS
3.32	Carnarvon Street	Gladstone Road	133	140	7	RHS
3.33	Carnarvon Street	Childers Road	39	104	65	LHS
3.34	Carnarvon Street	Childers Road	231	271	40	LHS
3.35	Carnarvon Street	Childers Road	172	188	16	RHS
3.36	Carnarvon Street	Anzac Street	55	120	65	RHS
3.37	Centennial Marine Drive	Sailsbury Road	436	443	7	RHS

Α	В	C	D	E	F	G
es ID#	Road	Intersection	Start	End	Total	Side
3.38	Centennial Marine Drive	Sailsbury Road	380	400	20	RHS
3.39	Centennial Marine Drive	Sailsbury Road	380	498	118	LHS
3.40	Centennial Marine Drive	Sailsbury Road	84	104	20	Both
3.41	Centennial Marine Drive	Sailsbury Road	356	376	20	Both
3.42	Charles Street	Ormond Road	10	18	8	RHS
3.43	Childers Road	Reads Quay	22	35	13	LHS
3.44	Childers Road	Reads Quay	45	50	5	RHS
3.45	Childers Road	Reads Quay	0	8	8	LHS
3.46	Childers Road	Reads Quay	0	5	5	RHS
3.47	Childers Road	Customhouse Street	22	40	18	LHS
3.48	Childers Road	Lowe Street	49	62	13	LHS
3.49	Childers Road	Cobden Street	83	90	7	RHS
3.50	Childers Road	Peel Street	48	62	14	LHS
3.51	Childers Road	Grey Street	43	50	7	RHS
3.52	Childers Road	Grey Street	93	100	7	RHS
3.53	Childers Road	Grey Street	58	65	7	RHS
3.54	Childers Road	Grey Street	0	41	41	All
3.55	Childers Road	Titoki Street	88	113	25	LHS
3.56	Childers Road	Queens Road	30	48	18	LHS
3.57	Childers Road	Queens Road	68	83	15	LHS
3.58	Childers Road	Lowe Street	0	15	15	All
3.59	Childers Road	Peel Street	0	26	26	All
3.60	Childers Road	Bright Street	30	35	5	LHS
3.61	Childers Road	Bright Street	51	61	10	LHS
3.62	Childers Road	Bright Street	0	20	20	All
3.63	Childers Road	Cobden Street	0	15	15	All
3.64	Childers Road	Carnarvon Street	0	35	35	All
3.65	Childers Road	Carnarvon Street	132	140	8	LHS
3.66	Childers Road	Roebuck Road	0	43	43	LHS
3.67	Childers Road	Roebuck Road	0	63	63	RHS
3.68	Childers Road	Disraeli Street	203	284	81	LHS
3.69	Childers Road	Centennial Crescent	0	15	15	Both
3.70	Childers Road	Foster Street	0	18	18	Both
3.71	Childers Road	Collins Street	0	10	10	RHS
3.72	Childers Road	Queens Road	0	10	11	Both
3.73	Childers Road	Muir Street	0	14	14	Both
3.74	Childers Road	Waverly Street	0	9	9	Both
3.74	Childers Road	MacDonald Street	0	9 13	13	LHS
3.76	Childers Road	MacDonald Street	0	28	28	RHS
3.76	Childers Road	Chamers Road	0	30	30	RHS
3.78	Clarence Street	Gladstone Road		14	9	Both
3.78	Cobden Street	Childers Road	5	9	9	All
			-	-		
3.80	Cobden Street	Palmerston Road	67	82	15	Both
3.81	Cobden Street	Palmerston Road	114	128	14	LHS
3.82	Cobden Street	Gladstone Road	17	29	12	LHS
3.83	Cobden Street	Gladstone Road	52	58	6	LHS
3.84	Cobden Street	Palmerston Road	0	10	10	All
3.85	Cobden Street	Gladstone Road	0	10	10	All
3.86	Cobham Place	Aberdeen Road	8	15	7	Both

Α	В	C	D	E	F	G
es ID#	Road	Intersection	Start	End	Total	Side
3.88	Crawford Road	Esplanade	21	41	20	LHS
3.89	Crawford Road	End	78	129	51	End
3.90	Crawford Road	Parau Street	197	291	94	Both
3.91	Crawford Road	Wainui Road	0	86	86	LHS
3.92	Crawford Road	Wainui Road	86	920	834	RHS
3.93	Customhouse Street	Kahutia Street	218	307	89	Both
3.94	Customhouse Street	Gladstone Road	50	57	7	RHS
3.95	Customhouse Street	Gladstone Road	27	30	3	LHS
3.96	Customhouse Street	Gladstone Road	111	117	6	LHS
3.97	Customhouse Street	Childers Road	15	19	4	RHS
3.98	Customhouse Street	Childers Road	101	111	10	RHS
3.99	Customhouse Street	Childers Road	142	145	3	LHS
3.100	Customhouse Street	Childers Road	166	175	9	LHS
3.101	Customhouse Street	Childers Road	167	176	9	RHS
3.102	Customhouse Street	Pitt Street	0	10	10	LHS
3.103	Customhouse Street	Pitt Street	264	274	10	LHS
3.104	Customhouse Street	Kahutia Street	332	342	10	RHS
3.105	Customhouse Street	Kahutia Street	351	359	8	RHS
3.106	Customhouse Street	Kahutia Street	202	214	12	LHS
3.100	Darwin Road	Heatherlea Street	150	300	150	Both
3.107	Darwin Road	Heatherlea Street	150	280	130	LHS
3.109	De Lautour Road	Kara Street	35	74	39	Both
3.110	De Lautour Road	Kara Street	120	135	15	RHS
3.111	De Lautour Road	Kara Street	153	193	40	RHS
3.112	De Lautour Road	Huxley Road	0	7	7	Both
3.113	Derby Street	Palmerston Road	70	85	15	LHS
3.114	Derby Street	Palmerston Road	120	131	11	RHS
3.115	Derby Street	Palmerston Road	146	152	6	LHS
3.116	Derby Street	Palmerston Road	150	155	5	RHS
3.117	Derby Street	Gladstone Road	26	34	8	LHS
3.118	Derby Street	Gladstone Road	52	64	12	LHS
3.119	Derby Street	Gladstone Road	75	90	15	RHS
3.120	Derby Street	Gladstone Road	100	140	40	RHS
3.121	Derby Street	Gladstone Road	461	468	7	LHS
3.122	Derby Street	Palmerston Road	0	14	14	All
3.123	Derby Street	Childers Road	0	45	45	Both
3.124	Disraeli Street	Gladstone Road	46	62	16	LHS
3.125	Disraeli Street	Childers Road	153	169	16	End
3.126	Disraeli Street	Gladstone Street	0	6	6	All
3.127	Disraeli Street	Palmerston Road	0	5	5	All
3.128	Dominey Street	Graham Road	0	7	7	Both
3.129	Endcliffe Road	Baty Street	52	125	73	RHS
3.130	Endcliffe Road	Baty Street	0	6	6	LHS
3.131	Endcliffe Road	Baty Street	30	86	56	LHS
3.132	Endcliffe Road	Cambridge Terrace	329	371	42	RHS
3.132	Endcliffe Road	Wainui Road	113	167	42 54	RHS
3.133	Endcliffe Road	Wainui Road	133	167	33	LHS
						LHS
3.135	Esplanade	Rutene Road	16	25	9	
3.136	Esplanade	Rutene Road	94	127	33	LHS

A	B	С	D	E	F	G
es ID#	Road	Intersection	Start	End	Total	Side
3.138	Esplanade	Rawiri Street	48	56	8	LHS
3.139	Esplanade	Rawiri Street	55	71	16	RHS
3.140	Esplanade	Wainui Road	83	95	12	LHS
3.141	Esplanade	Wainui Road	101	108	7	LHS
3.142	Esplanade	Wainui Road	116	120	4	LHS
3.143	Esplanade	Wainui Road	129	146	17	LHS
3.144	Findlay Street	Barry Park	11	15	4	LHS
3.145	Findlay Street	Barry Park	27	32	5	LHS
3.146	Fitzherbert Street	Stout Street	3	15	12	RHS
3.147	Fitzherbert Street	Stout Street	38	49	11	RHS
3.148	Gladstone Road	Abbott Street	0	8	8	Both
3.149	Gladstone Road	Aberdeen Road	0	10	10	Both
3.150	Gladstone Road	Albert Street	0	9	9	Both
3.151	Gladstone Road	Bloomfield Road	0	10	10	Both
3.152	Gladstone Road	Campion Road	148	264	116	LHS
3.153	Gladstone Road	Campion Road	0	79	79	RHS
3.154	Gladstone Road	Steed Avenue	179	200	21	LHS
3.155	Gladstone Road	Carnavon Street	0	11	11	Both
3.156	Gladstone Road	Chalmers Road	0	7	7	Both
3.157	Gladstone Road	Clarence Street	0	5	5	LHS
3.158	Gladstone Road	Cobden Street	170	186	16	LHS
3.150	Gladstone Road	Cobden Street	121	138	17	RHS
3.160	Gladstone Road	Cobden Street	0	4	4	Both
3.160	Gladstone Road	Collins Street	164	4	4	LHS
3.162	Gladstone Road	Collins Street		171	10	Both
3.162	Gladstone Road	Cook Street	0	5		
	Gladstone Road		-		5	Both
3.164	-	Customhouse Street	44	52	8	LHS
3.165	Gladstone Road	Desmond Road	0	7	7	Both
3.166	Gladstone Road	Grafton Road	0	10	10	Both
3.167	Gladstone Road	Mill Road	33	62	29	Both
3.168	Gladstone Road	Mill Road	0	9	9	Both
3.169	Gladstone Road	Reads Quay	9	29	20	RHS
3.170	Gladstone Road	Stanley Road	64	89	25	RHS
3.171	Gladstone Road	Stanley Road	20	67	47	LHS
3.172	Gladstone Road	Steed Avenue	0	8	8	Both
3.173	Gladstone Road	Wellington Street	0	5	5	Both
3.174	Graham Road	De Lautour Road	113	163	50	RHS
3.175	Graham Road	De Lautour Road	100	140	40	LHS
3.176	Graham Road	Iranui Road	47	157	110	LHS
3.177	Graham Road	Iranui Road	60	117	57	RHS
3.178	Graham Road	Iranui Road	131	138	7	RHS
3.179	Graham Road	Dominey Street	0	7	7	Both
3.180	Grey Street	River	0	10	10	End
3.181	Grey Street	Palmerston Road	26	37	11	RHS
3.182	Grey Street	Palmerston Road	46	57	11	RHS
3.183	Grey Street	Palmerston Road	60	70	10	RHS
3.184	Grey Street	Palmerston Road	70	78	8	RHS
3.185	Grey Street	Palmerston Road	89	95	6	RHS
3.186	Grey Street	Palmerston Road	102	107	5	RHS

	B	coming stopping, sta		E	gun	der clause 7 of the Traffic a
A Res ID#	Road	Intersection	Start	End	F Total	G Side
3.188	Grey Street	Gladstone Road	53	59	6	LHS
3.189		Gladstone Road	90	97	7	LHS
	Grey Street	-			7	LHS
3.190	Grey Street	Gladstone Road	101	108		
3.191	Grey Street	Gladstone Road	90	100	10	RHS
3.192	Grey Street	Childers Road	6	12	6	RHS
3.193	Grey Street	Kahutia Street	110	180	70	LHS
3.194	Grey Street	Kahutia Street	143	204	61	RHS
3.195	Grey Street	Salisbury Road	36	41	5	RHS
3.196	Grey Street	Kahutia Street	0	11	11	All
3.197	Gwyneth Place	Joanne Street	112	146	34	RHS
3.198	Hall Street	Railway Lane	39	53	14	LHS
3.199	Hall Street	Railway Lane	47	53	6	RHS
3.200	Hardy Lane	Bright Street	48	54	6	RHS
3.201	Hardy Lane	Bright Street	83	95	12	RHS
3.202	Hardy Lane	Bright Street	83	95	12	LHS
3.203	Hardy Lane	Bright Street	0	23	23	Both
3.204	Hirini Street	Crawford Road	241	254	13	LHS
3.205	Huxley Road	De Lautour Road	8	23	15	LHS
3.206	Huxley Road	De Lautour Road	8	23	15	RHS
3.207	Huxley Road	Lyell Road	87	131	44	Both
3.208	Innes Street	Stanley Road	0	41	41	Both
3.209	Innes Street	Stanley Road	41	77	36	LHS
3.210	Innes Street	Stanley Road	432	657	225	LHS
3.211	Innes Street	Stanley Road	818	826	8	LHS
3.212	Iranui Road	Graham Road	0	21	21	LHS
3.213	Kahutia Street	Customhouse Street	83	90	7	RHS
3.214	Kahutia Street	Customhouse Street	94	99	5	RHS
3.215	Kahutia Street	Cobden Street	0	20	20	RHS
3.216	Kahutia Street	Customhouse Street	0	6	6	Both
3.217	Kahutia Street	Lowe Street	0	6	6	All
3.217	Kahutia Street	Peel Street	0	7	7	All
3.219	Kahutia Street	Bright Street	0	7	7	All
3.220	Kahutia Street	Grey Street	0	9	9	All
3.220	Kaiti Beach Road	Rakaiatane Road	0	71	71	LHS
3.221	Knox Street	School Field	0	9	9	LHS
				-		
3.223	Knox Street	School Field	21	35	14	RHS
3.224	Knox Street	School Field	18	26	8	LHS
3.225	Leith Street	Disraeli Street	185	208	23	RHS
3.226	Lowe Street	Reads Quay	0	4	4	Both
3.227	Lowe Street	Reads Quay	34	40	6	RHS
3.228	Lowe Street	Childers Road	3	9	6	All
3.229	Lowe Street	Childers Road	20	27	7	Both
3.230	Lowe Street	Childers Road	38	49	11	RHS
3.231	Lowe Street	Childers Road	80	103	23	RHS
3.232	Lowe Street	Childers Road	122	128	6	LHS
3.233	Lowe Street	Kahutia Street	447	456	9	All
3.234	Lytton Road	Ormond Road	9	18	9	RHS
3.235	Lytton Road	Potae Ave	0	37	37	RHS
3.236	Lytton Road	Stout Street	27	36	9	LHS
3.237	Lytton Road	Byron Street	150	159	9	RHS

A	В	С	D	E	F	der clause 7 of the Traffic a G
es ID#	Road	Intersection	Start	End	Total	Side
3.238	Lytton Road	Byron Street	175	179	4	RHS
3.239	Lytton Road	Byron Street	52	192	140	LHS
3.240	Lytton Road	Gladstone	13	36	23	LHS
3.241	Lytton Road	Bulwer Road	191	214	23	RHS
3.242	Lytton Road	Karamu Street	62	70	8	RHS
3.243	Lytton Road	Karamu Street	80	90	10	RHS
3.244	Lytton Road	Titoki Street	113	119	6	LHS
3.245	Lytton Road	Titoki Street	9	31	22	LHS
3.246	Lytton Road	Birrell Street	8	38	30	RHS
3.247	Lytton Road	Munro Street	18	102	84	RHS
3.248	Lytton Road	Parker Street	159	196	37	LHS
3.249	Lytton Road	Munro Street	66	120	54	LHS
3.250	Lytton Road	Andrew Street	111	54	-57	RHS
3.251	MacDonald Street	Childers Road	207	213	6	All
3.252	Mill Road	Gladstone Road	14	20	6	Both
3.253	Mill Road	Noel Bull Ave	105	131	26	Both
3.254	Mill Road	Noel Bull Ave	0	5	5	RHS
3.255	Nelson Road	Anita Grove	186	194	8	Both
3.256	Ormond Road	Hall Street	194	203	9	RHS
3.257	Ormond Road	Hall Street	117	151	34	LHS
3.257	Ormond Road	Ballance Street	5	21	16	LHS
3.259	Ormond Road	Wi Pere Street	18	47	29	LHS
	-					
3.260	Ormond Road	Wi Pere Street	258	306	48	RHS
3.261	Ormond Road	Wi Pere Street	266	290	24	LHS
3.262	Ormond Road	Wi Pere Street	335	411	76	LHS
3.263	Ormond Road	Wi Pere Street	418	443	25	RHS
3.264	Ormond Road	Sheridan Street	264	298	34	LHS
3.265	Ormond Road	Rua Street	5	48	43	RHS
3.266	Ormond Road	Ada Beer Place	468	476	8	LHS
3.267	Ormond Road	Valley Road	58	105	47	RHS
3.268	Ormond Road	Charles Street	4	29	25	RHS
3.269	Ormond Road	Charles Street	50	65	15	LHS
3.270	Ormond Road	Mary Street	7	23	16	LHS
3.271	Ormond Road	Mary Street	245	514	269	RHS
3.272	Ormond Road	Lytton Road	0	120	120	LHS
3.273	Ormond Road	Ruru Avenue	0	11	11	LHS
3.274	Ormond Road	Vogel Street	5	14	9	Both
3.275	Ormond Road	Rutene Road	86	156	70	Both
3.276	Palmerston Road	Peel Street	3	9	6	LHS
3.277	Palmerston Road	Peel Street	35	41	6	LHS
3.278	Palmerston Road	Peel Street	8	50	42	RHS
3.279	Palmerston Road	Peel Street	92	109	17	LHS
3.280	Palmerston Road	Peel Street	97	116	19	RHS
3.281	Palmerston Road	Bright Street	7	63	56	RHS
3.282	Palmerston Road	Bright Street	9	19	10	LHS
3.283	Palmerston Road	Bright Street	37	59	22	LHS
3.284	Palmerston Road	Grey Street	235	248	13	All
3.285	Palmerston Road	Derby Street	357	374	17	All
3.286	Palmerston Road	Cobden Street	591	600	9	All
3.287	Palmerston Road	Cobden Street	124	128	4	LHS

A	В	С	D	E	F	G
es ID#	Road	Intersection	Start	End	Total	Side
3.288	Palmerston Road	Carnarvon Street	815	823	8	LHS
3.289	Palmerston Road	Carnarvon Street	97	123	26	RHS
3.290	Palmerston Road	Disraeli Street	1065	1072	7	All
3.291	Palmerston Road	Roebuck Road	1259	1272	13	All
3.292	Parkinson Street	Innes Street	39	57	18	RHS
3.293	Parkinson Street	Innes Street	84	105	21	RHS
3.294	Parkinson Street	Solander Street	91	135	44	LHS
3.295	Parkinson Street	Solander Street	385	402	17	LHS
3.296	Peel Street	Palmerston Road	9	25	16	RHS
3.297	Peel Street	Reads Quay	82	90	8	LHS
3.298	Peel Street	Reads Quay	110	119	9	LHS
3.299	Peel Street	Gladstone Road	62	65	3	LHS
3.300	Peel Street	Gladstone Road	112	116	4	LHS
3.301	Peel Street	Childers Road	0	5	5	LHS
3.302	Peel Street	Childers Road	0	9	9	RHS
3.303	Peel Street	Childers Road	76	91	15	RHS
3.304	Peel Street	Childers Road	23	31	8	RHS
3.305	Peel Street	Kahutia Street	0	0	0	ALL
3.306	Pickering Street	Huxley Road	49	56	7	Both
3.300				63	4	RHS
3.307	Pickering Street Pitt Street	Huxley Road	59	6		LHS
		Reads Quay	0		6	
3.309	Pitt Street	Reads Quay	156	159	3	LHS
3.310	Potae Avenue	Lytton Road	0	8	8	RHS
3.311	Potae Avenue	Lytton Road	23	49	26	RHS
3.312	Rakaiatane Road	Crawford Road	0	660	660	LHS
3.313	Reads Quay	Gladstone Road	5	17	12	Both
3.314	Reads Quay	Gladstone Road	141	147	6	LHS
3.315	Reads Quay	Gladstone Road	141	144	3	RHS
3.316	Reads Quay	Childers Road	0	7	7	RHS
3.317	Reads Quay	Childers Road	64	72	8	RHS
3.318	Reads Quay	Pitt Street	0	5	5	RHS
3.319	Reads Quay	Pitt Street	25	38	13	RHS
3.320	Reads Quay	Pitt Street	32	47	15	LHS
3.321	Reads Quay	Gladstone Road	0	16	16	RHS
3.322	Reads Quay	Gladstone Road	0	5	5	LHS
3.323	Reads Quay	Gladstone Road	55	72	17	LHS
3.324	Reads Quay	Gladstone Road	82	100	18	RHS
3.325	Reads Quay	Gladstone Road	147	174	27	RHS
3.326	Reads Quay	Lowe street	0	21	21	RHS
3.327	Reads Quay	Lowe street	81	88	7	LHS
3.328	Roebuck Road	Heron Place	0	7	7	LHS
3.329	Roebuck Road	Heron Place	62	76	14	RHS
3.330	Roebuck Road	Aberdeen Road	6	21	15	RHS
3.331	Roebuck Road	Root Street	5	11	6	LHS
3.332	Roebuck Road	Root Street	54	66	12	LHS
3.333	Roebuck Road	Williams Street	0	15	15	RHS
3.334	Roebuck Road	Williams Street	0	93	93	LHS
3.335	Roebuck Road	Norman Road	0	168	168	RHS
3.336	Roebuck Road	Norman Road	179	184	5	RHS

A	В	<u>с</u>	D	E	F	G
es ID#	Road	Intersection	Start	End	Total	Side
3.338	Roebuck Road	Palmerston Road	0	47	47	LHS
3.339	Roebuck Road	Leith Street	0	10	10	LHS
3.340	Roebuck Road	Leith Street	31	37	6	LHS
3.341	Roebuck Road	Leith Street	44	55	11	LHS
3.342	Roebuck Road	Childers Road	988	997	9	RHS
3.343	Roebuck Road	Childers Road	1012	1031	19	LHS
3.344	Roebuck Road	Childers Road	1014	1026	12	RHS
3.345	Roebuck Road	Gladstone Road	261	279	18	LHS
3.346	Roebuck Road	Gladstone Road	303	319	16	RHS
3.347	Roebuck Road	Gladstone Road	326	340	14	LHS
3.348	Roebuck Road	Childers Road	0	70	70	Both
3.349	Roebuck Road	Childers Road	82	175	93	LHS
3.350	Roebuck Road	Childers Road	88	93	5	RHS
3.351	Roebuck Road	Childers Road	175	232	57	RHS
3.352	Roebuck Road	Anzac Street	0	31	31	Both
3.353	Rua Street	Ormond Road	8	17	9	Both
3.354	Rua Street	Perry Street	16	49	33	Both
3.355	Rua Street	Perry Street	71	96	25	Both
3.356	Rua Street	Perry Street	13	47	34	Both
3.357	Rutene Road	Tyndall Road	52	196	144	LHS
3.358	Rutene Road	Craig Road	214	249	35	Both
3.359	Rutene Road	De Lautour Road	10	21	11	LHS
3.360	Rutene Road	Hinaki Street	201	223	22	RHS
3.361	Salisbury Road	Grey Street	70	76	6	LHS
3.362	Salisbury Road	Grey Street	80	85	5	RHS
3.363	Salisbury Road	Grey Street	215	220	5	LHS
3.364	Salisbury Road	Grey Street	213	220	3	RHS
3.365	Salisbury Road	Roberts Road	5	10	5	LHS
3.366	Salisbury Road	Roberts Road	15	20	5	RHS
	,					
3.367	Salisbury Road	Roberts Road	126	131	5	LHS
3.368	Salisbury Road	Roberts Road	136	141	5	RHS
3.369	Sheridan Street	Ormond Road	0	5	5	Both
3.370	Stanley Road	Gladstone Road	25	30	5	LHS
3.371	Stanley Road	Gladstone Road	21	42	21	RHS
3.372	Stanley Road	Gladstone Road	51	56	5	LHS
3.373	Stanley Road	Bayley Street	5	10	5	Both
3.374	Stanley Road	Gladstone Road	262	268	6	RHS
3.375	Stanley Road	School Road	493	501	8	Both
3.376	Stanley Road	Lyndhurst Street	0	12	12	Both
3.377	Stanley Road	Anzac Street	1435	1481	46	Both
3.378	Stanley Road	Train Tracks	0	68	68	LHS
3.379	Stanley Road	Train Tracks	0	43	43	RHS
3.380	Stanley Road	Innes Street	90	117	27	LHS
3.381	Stanley Road	Innes Street	131	167	36	LHS
3.382	Stanley Road	Innes Street	53	86	33	RHS
3.383	Stanley Road	Innes Street	137	142	5	RHS
3.384	Stanley Road	Awapuni Road	0	30	30	Both
3.385	Stevenson Lane	North	0	13	13	RHS
3.386	Stevenson Lane	West	0	12	12	RHS

Α	В	С	D	E	F	der clause 7 of the Traffic a G
Res ID#	Road	Intersection	Start	End	Total	Side
3.388	Stout Street	Whitmore Street	30	43	13	LHS
3.389	Stout Street	Fitzhebert Street	42	69	27	RHS
3.390	Stout Street	Elm Street	170	265	95	RHS
3.391	Stout Street	Pine Steret	111	135	24	Both
3.392	Stout Street	Ward Street	30	65	35	Both
3.393	Stout Street	Whitmore Street	0	5	5	Both
3.394	Stout Street	Atkinson Street	0	12	12	All
3.395	Temple Street	Derby Street	91	103	12	Both
3.396	Titoki Street	Childers Raod	0	24	24	LHS
3.397	Tupaea Street	Innes Street	210	224	14	LHS
3.398	Turenne Street	De Lautour Road	17	23	6	LHS
3.399	Turenne Street	De Lautour Road	39	48	9	LHS
3.400	Turenne Street	De Lautour Road	54	70	16	LHS
3.401	Vogel Street	Ormond Road	0	32	32	LHS
3.402	Vogel Street	Ormond Road	0	11	11	RHS
3.402	Vogel Street	Ormond Road	57	70	13	LHS
3.404	Vogel Street	Ormond Road	79	114	35	RHS
3.405	Vogel Street	Ormond Road	70	83	11	LHS
3.406	Wainui Road (SH35)	Rutene Road	9	20	11	RHS
3.407	Wainui Road (SH35)	Rutene Road	175	186	11	RHS
3.408	Wainui Road (SH35)	Rutene Road	204	215	11	RHS
3.409	Wainui Road (SH35)	Rutene Road	250	259	9	LHS
3.410	Wainui Road (SH35)	Rutene Road	290	312	22	RHS
3.411	Wainui Road (SH35)	Rutene Road	250	295	34	RHS
3.412	Wainui Road (SH35)	Craig Road	319	329	10	RHS
3.412	Wainui Road (SH35)	Rutene Road	319	412	13	LHS
3.413	Wainui Road (SH35)	Endcliffe Road	4	11	7	LHS
3.415	Wainui Road (SH35)	Endcliffe Road	47	76	29	LHS
3.416	Wainui Road (SH35)	Endcliffe Road	197	206	9	LHS
3.417	Wainui Road (SH35)	London Street	7	58	51	RHS
3.417	Wainui Road (SH35)	Craig Road	319	333	14	RHS
3.418	Wainui Road (SH35)	Crawford Road	8	53	45	LHS
3.419	Wainui Road (SH35)	Crawford Road	293	297	43	RHS
3.420	Wainui Road (SH35)	De Lautour Road	5	56	51	RHS
3.421	Wainui Road (SH35)	Shaw Street	7	15	8	RHS
3.422 3.423	Walnul Road (SH35) Walnul Road (SH35)	Lewis street	3	9	0 6	RHS
	Walnul Road (SH35) Wainul Road (SH35)					RHS
3.424	()	Lewis Street	125	131 10	6	LHS
3.425	Wainui Road (SH35)	Ropata Street	5		5	
3.426	Wainui Road (SH35)	Maude Street	8	63	55	RHS
3.427	Wainui Road (SH35)	Maki Street	4	10	6	RHS
3.428	Wainui Road (SH35)	Dickson Street	2860	2865	5	LHS
3.429	Wainui Road (SH35)	Dickson Street	82	88	6	LHS
3.430	Wainui Road (SH35)	Parau Street	0	60	60	LHS
3.431	Wainui Road (SH35)	Stevenson Lane	2990	2995	5	RHS
3.432	Wainui Road (SH35)	Harris Street	47	54	7	RHS
3.433	Wainui Road (SH35)	Harris Street	68	293	225	RHS
3.434	Wainui Road (SH35)	Esplanade	0	84	84	LHS
3.435	Wainui Road (SH35)	Esplanade	100	117	17	LHS

Table	Table 4 : District wide resolutions concerning stopping standing and parking under clause 7 of the Traffic and Parking Bylaw2021									
Res ID#	Resolution									
	The following resolution is made under clause 7 of the Tairāwhiti Traffic and Parking Bylaw 2021, the stopping, standing or parking of a heavy motor vehicle that has a gross weight exceeding 8,000kg is prohibited for a period of more than 60 minutes in any public place where there is adjacent residential zoned land on either side of the road, except on arterial routes as defined in the Tairāwhiti Resource Management Plan.									

 Table 13 : Resolutions concerning the control of vehicles on roads under clause 20 of the Traffic and Parking Bylaw 2021.

 Resolution

 14.1
 The following resolution is made under clause 20 of the Tairāwhiti Traffic and Parking Bylaw 2021, without the prior written consent of Council the transport of stock in a heavy motor vehicle on urban roads, except on arterial routes as defined in the Tairāwhiti Resource Management Plan, is prohibited.

 14.2
 The following resolution is made under clause 20 of the Tairāwhiti Traffic and Parking Bylaw 2021, without the prior written consent of Council, heavy vehicles transiting the gisborne city urban area are restricted to State Highway 35 and Ormond Road, Esplanade, Hirini Street, Rakaiatane Road and Kaiti Back Road, as indicated in figure 14.2.1 forming part of the resolution.

 Figure 14.2.1: Resolution 14.2 - Heavy vehicle route restrictions

The following resolution is made under clause 8 of the Tairāwhiti Traffic and Parking Bylaw 2021 ("Bylaw").

In this resolution, unless the context otherwise requires:

(a) terms have the same meaning as they do in the Bylaw; and

(b) approved disabled person's parking permit has the same meaning as in the Land Transport (Road User) Rule 2004. a valid mobility parking permit issued by CCS Disability Action.

(c) disabled parking area means any area described in table 9 below, being a place on the road specified in column B, from the side road centreline or feature specified in column C, for the distance between the start and end points specified in column E and F respectively, on the side of the road indicated in column H.

All traffic control devices corresponding to these restrictions (such as marking and signs) are authorised for the purposes of the Land Transport (Traffic Devices) Rule 2004.

Related Information: Parking in a disabled parking area is restricted by clause 6.4 of the Land Transport Rule.

Table 5 Resolutions concerning special vehicle parking Parking (MOBILITY)

				(Columns	5			
Α	В	С	D	E	F	G	н	I	J
ResID	Road	Intersection	Parking Restriction	Start	End	Total	Side	Description	Time Limit
5.1	Bright Street	Childers Road	Mobility Park	26	38	12	RHS	2 parks	
5.2	Centennial Marine Drive	Salisbury Road	Mobility Park	424	429	5	RHS	Olympics pools	
5.3	Centennial Marine Drive	Salisbury Road	Mobility Park	435	438	3	RHS	Olympics pools	
5.4	Customhouse Street	Gladstone Road	Mobility Park	110	114	4	LHS		
5.5	Derby Street	Gladstone Road	Mobility Park	51.6	58.8	7.2	RHS	M18	2hr Restriction
5.6	Disraeli Street	Childers Road	Mobility Park	145	150	5	RHS		
5.7	Fitzherbert Street	Ormond Road	Mobility Park	30	33	3	LHS	P60	
5.8	Fitzherbert Street	Ormond Road	Mobility Park	35	38	3	LHS	P60	
5.9	Fitzherbert Street	Ormond Road	Mobility Park	88	91	3	LHS	P60	
5.10	Gladstone Road	Customhouse Street	Mobility Park	55	59	4	LHS	M82A	2hr Restriction
5.11	Gladstone Road	Lowe Street	Mobility Park	10	27	17	RHS	M115 & 115A	2hr Restriction
5.12	Gladstone Road	Lowe Street	Mobility Park	83	98	15	LHS	M52 & M52A	2hr Restriction
5.13	Gladstone Road	Peel Street	Mobility Park	11	25	14	RHS	M117 & M117A	2hr Restriction
5.14	Gladstone Road	Peel Street	Mobility Park	88	98	10	LHS	M50 & M50A	2hr Restriction
5.15	Gladstone Road	Grey Street	Mobility Park	44	51	7	LHS	M27A	2hr Restriction
5.16	Gladstone Road	Cobden Street	Mobility Park	27	34	7	RHS	P60	
5.17	Gladstone Road	Carnarvon Street	Mobility Park	144	151	7	RHS	P60	
5.18	Gladstone Road	Bright Street	Mobility Park	86	90	4	LHS	P29	2hr Restriction
5.19	Gladstone Road	Bright Street	Mobility Park	12	25	13	RHS	M134 & M134A	2hr Restriction
5.20	Gladstone Road	Reads Quay	Mobility Park	122	125	3	RHS	P30	
5.21	Gladstone Road	Stanley Road	Mobility Park	121	126	5	LHS		
5.22	Gladstone Road	Cobden Street	Mobility Park	10	16	6	LHS		
5.23	Grey Street	River	Mobility Park	99	103	4	LHS		
5.24	Grey Street	River	Mobility Park	174	177	3	RHS	P60	
5.25	Grey Street	Palmerston Road	Mobility Park	98	101	3	LHS	M146	2hr Restriction
5.26	Grey Street	Palmerston Road	Mobility Park	125	128	3	RHS	M166	2hr Restriction
5.27	Grey Street	Gladstone Road	Mobility Park	43	51	8	RHS	M28	2hr Restriction
5.28	Grey Street	Salisbury Road	Mobility Park	42	51	9	RHS		
5.29	Grey Street Carpark	Bright Street	Mobility Park	48	58	10	LHS	GCP	8hr Restriction
5.30	Hardy Lane	Bright Street	Mobility Park	5	11	6	RHS	M221	2hr Restriction
5.31	Kaiti Beach Road	Crawford Road	Mobility Park	558	572	14	RHS		
5.32	Lowe Street	Childers Road	Mobility Park	70	78	8	RHS		
5.33	Peel Street	Palmerston Road	Mobility Park	90	96	6	RHS	M116	2hr Restriction
5.34	Peel Street	Gladstone Road	Mobility Park	40	43	3	RHS	M51	2hr Restriction
5.35	Peel Street	Childers Road	Mobility Park	50	56	6	RHS		
5.36	Potae Avenue	Lytton Road	Mobility Park	8	12	4	LHS		

	Table 5 (cont): Resolutions concerning special vehicle parking Parking (MOBILITY)												
Α	В	С	D	Е	F	G	Н	I	J				
ResID	Road	Intersection	Parking Restriction	Start	End	Total	Side	Description	Time Limit				
5.37	Reads Quay	Lowe Street	Mobility Park	5	10	5	LHS	M105	2hr Restriction				
5.38	Reads Quay	Pitt Street	Mobility Park	6	11	5	LHS						
5.39	Stout Street	Fitzherbert Street	Mobility Park	82	90	8	LHS						
5.40	Stout Street	Fitzherbert Street	Mobility Park	122	130	8	LHS						
5.41	Stout Street	Mason Street	Mobility Park	287	296	9	LHS						
5.42	Turenne Street	De Lautour Road	Mobility Park	30	34	4	RHS						

The following resolutions are made under clause 8 of the Tairāwhiti Traffic and Parking Bylaw 2021 ("Bylaw").

The driver or person in charge of a vehicle must not stop, stand or park the vehicle in a Restricted Parking Area contrary to the restriction specified in column J.

In this resolution, unless the context otherwise requires,

(a) terms have the same meaning as in the Bylaw,

(b) Restricted Parking Area means any area described in table 2 below, being a place on the road specified in column B, from the side road centreline or feature specified in column C, the manner of parking restriction specified in column D, for the distance between the start and end points specified in column E and F respectively, on the side of the road indicated in column I.

All traffic control devices corresponding to these restrictions (such as marking and signs) are authorised for the purposes of the Land Transport (Traffic Devices) Rule 2004.

Table 6 Resolutions concerning Restricted Parking in Gisborne City

				(Columns	5			
А	В	с	D	E	F	G	н	I	J
ResID#	Road	Intersection	Parking Restriction	Start	End	Total	Side	Description	Time Limit
6.1	Esplanade	Cawford Road	Boat Trailer Parking	9	60	51	RHS		24hrs 7days
6.2	Works Car Park	Esplanade		9	52	43	Both		24hrs 7days
6.3	Works Car Park	Cawford Raod	Shared Public/Boat Trailer	9	48	39	Both		Boat trailer only before 8am, shared car/boat trailer parking thereafter - 7 Days
6.4	Bright Street	River	Loading Zone	10	15	5	LHS		P5 LZ
6.5	Bright Street	Childers Road	Loading Zone	20	26	6	RHS		P5 LZ
6.6	Central Street	Sheehan Street	Loading Zone	77	102	25	LHS	Central School	P5 8-9 am, 2.30 - 3.30pm Monday to Friday
6.7	Central Street	Sheehan Street	Loading Zone	82	105	23	RHS	Central School	P5 8-9 am, 2.30 - 3.30pm Monday to Friday
6.8	Customhouse Street	Gladstone Road	Loading Zone	12	25	13	RHS		Police and Goods vehicles only Loading Zone at all times
6.9	Gladstone Road	Reads Quay	Loading Zone	52	67	15	RHS		P5 Goods Vehicle Only
6.10	Gladstone Road	Reads Quay	Loading Zone	128	142	14	RHS		P5 Gooods Vehicle Only
6.11	Gladstone Road	Lowe Street	Loading Zone	9	20	11	LHS		P5 Goods Vehicle Only
6.12	Gladstone Road	Peel Street	Loading Zone	8	21	13	LHS		P5 Goods Vehicle Only
6.13	Gladstone Road	Peel Street	Loading Zone	92	101	9	RHS		P5 LZ
6.14	Gladstone Road	Bright Street	Loading Zone	11	24	13	LHS		P5 Goods Vehicle Only
6.15	Gladstone Road	Grey Street	Loading Zone	9	19	10	LHS		P5 Goods Vehicle Only
6.16	Gladstone Road	Grey Street	Loading Zone	91	102	11	RHS		P5 Goods Vehicle Only
6.17	Grey Street	River	Loading Zone	160	163	3	RHS		P5 Goods Vehicle Only
6.18	Graham Road	De Lautour Road	Loading Zone	217	231	14	RHS	Te Wharau School	P 5 2:30 -3.30pm Monday to Friday
6.19	Palmerston Road	Bright Street	Loading Zone	63	69	6	RHS		P10 LZ
6.20	Peel Street	Reads Quay	Loading Zone	10	24	14	LHS		P5 Goods Vehicle Only
6.21	Peel Street	Palmerston Road	Loading Zone	122	135	13	RHS		P5 Goods Vehicle Only
6.22	Peel Street	Gladstone Road	Loading Zone	12	22	10	LHS		P5 LZ
6.23	Peel Street	Gladstone Road	Loading Zone	37	57	20	RHS		P5 Goods Vehicle Only Taxi Fri-Sat 9pm-4am
6.24	Peel Street	Gladstone Road	Loading Zone	121	135	14	LHS		P5 Goods Vehicle Only

_					ning			Parking in Gis	
A	В	С	D	E	F	G	н	I	J
ResID#	Road	Intersection	Parking Restriction	Start	End	Total	Side	Description	Time Limit
6.25	Reads Quay	Gladstone Road	Loading Zone	9	22	13	LHS		P30 LZ Goods Vehilce Only
6.26	Reads Quay	Gladstone Road	Loading Zone	94	97	3	LHS		P15 LZ Goods Vehilce Only
6.27	Roebuck Road	Childers Road	Loading Zone	184	206	22	LHS	sborne intermediate Scho	P10 LZ 8.30am - 9.30am & 2.45pm - 3.30pr
6.28	The Esplanade	Wainui Road	Loading Zone	212	234	22	RHS		P5
6.29	Wainui Road	Rutene Road	Loading Zone	94	97	3	LHS	Kaiti School	P15 LZ
6.30	Rua Street	Ormond Road	Loading Zone	78	145	67	RHS	Managapa School	8.00-9.00am 2.30-3.30pm
6.31	Bright Street	Gladstone Road	Taxi Stand	14	35	21	RHS		
6.32	Carnarvan Street	Gladstone Road	Taxi Stand	32	46	14	RHS		
6.33	Lowe Street	Reads Quay	Taxi Stand	77	87	10	RHS		
6.34	Peel Street	Gladstone Road	Taxi Stand	37	57	20	RHS		P5 Goods Vehicle Only Taxi Fri-Sat 9pm-4a
6.35	Derby Street	Palmerston Road	Taxi Stand	96	120	24	LHS		9pm-4am Friday - Saturday
6.36	Derby Street	Childers Road	Taxi Stand	43	63	20	LHS		
6.37	Customhouse Street	Gladstone Road	Loading Zone	13	26	13	RHS		Police and Goods vehicles only at all times
6.38	Gladstone Road	Customhouse Street	Police Parks	10	23	13	LHS		Marked Police Vehicles Only
6.39	Gladstone Road	Peel Street	Motorcycle Park	98	101	3	LHS		Motorcycle Park Only
6.40	Gladstone Road	Grey Street	Motorcycle Park	90	97	7	LHS		Motorcycle Park Only
6.41	Grey Street	Palmerston Road	Motorcycle Park	147	155	8	RHS		Motorcycle Park Only
6.42	Lowe Street	Gladstone Road	Motorcycle Park	11	17	6	LHS		Motorcycle Park Only
6.43	Reads Quay	Gladstone Road	Motorcycle Park	141	144	3	RHS		Motorcycle Park Only
6.44	Palmerston Road	Grey Street	Motorcycle Park	83	89	6	RHS		Motorcycle Park Only
6.45	Roebuck Road	Gladstone Road	Motorcycle Park	42	50	8	RHS		Motorcycle Park Only
6.46	Grey Street	Palmerston Road	Pushbike Park	74	80	6	LHS		Pushbike Park Only
6.47	Gladstone Road	Cobden Street	Pushbike Park	9	14	5	LHS		Pushbike Park Only
6.48	Campion Road	Gladstone Road	No Truck Parking	0	211	211	RHS		Restricted 06.00 - 17.00
6.49	Campion Road	Gladstone Road	No Truck Parking	0	211	211	LHS		Restricted 06.00 - 17.00
6.50	Awapuni Road	Customhouse Street	No Parking Signs	12	168	156	LHS		"The Cut"
6.51	Childers Road	Titoki Street	Yellow Cordon	97	105	8	RHS		
6.52	Campion Road	Gladstone Road	Yellow Cordon	128	131	3	LHS		
6.53	Campion Road	Gladstone Road	Yellow Cordon	112	122	10	RHS		
6.54	Crawford Road	Esplanade	Yellow Cordon	74	91	17	RHS		
6.55	Disraeli Street	Childers Road	Yellow Cordon	150	153	3	RHS		
6.56	Findlay Street	Barry park	Yellow Cordon	19	27	8	RHS		Barry Park car park
6.57	Gladstone Road	Bright Street	Yellow Cordon	43	49	6	RHS		
6.58	Gladstone Road	Peel Street	Yellow Cordon	38	42	4	RHS		
6.59	Graham Road	Iranui Road	Yellow Cordon	42	48	6	RHS		Te Wharau School
6.60	Graham Road	Iranui Road	Yellow Cordon	53	57	4	RHS		Te Wharau School
6.61	Graham Road	Iranui Road	Yellow Cordon	117	131	14	RHS		Te Wharau School
6.62	Grey Street	Gladstone Road	Yellow Cordon	125	128	3	LHS		
6.63	Grey Street	Childers Road	Yellow Cordon	14	19	5	LHS		
6.64	Grey Street	Childers Road	Yellow Cordon	116	118	2	RHS		
6.65	Grey Street	Kahutia Street	Yellow Cordon	55	59	4	RHS		
6.66	Grey Street	River	Yellow Cordon	131	136	5	LHS		
6.67	Grey Street	River	Yellow Cordon	144	150	7	LHS		
6.68	Grey Street	River	Yellow Cordon	170	177	7	LHS		
6.69	,		Yellow Cordon	86		5	LHS		
6.69 6.70	Grey Car Park Peel Street	Bright Street Childers Road	Yellow Cordon Yellow Cordon	86 82	91 88	5 6	CNTR		

	Table 6 (cont): Resolutions concerning Restricted Parking in Gisborne City									
Α	В	С	D	Е	F	G	Н	I	J	
ResID#	Road	Intersection	Parking Restriction	Start	End	Total	Side	Description	Time Limit	
6.71	Peel Street	Childers Road	Yellow Cordon	97	116	19	CNTR			
6.72	Reads Quay	Lowe Street	Yellow Cordon	105	108	3	RHS			
6.73	Crawford Road	Esplanade	oat Trailers Past this p	31	81	50	RHS		Monday - Sunday 24/7	

The following resolutions are made under clause 8 of the Gisborne District Council Traffic and Parking Bylaw 2021 ("Bylaw").

The following areas are reserved as bus stops:

any area described in table 7 below, being a place on the road specified in column B, from the side road centreline or feature specified in column C, the manner of parking restriction specified in column D, for the distance from the side road centreline or feature specified in column F, on the side of the road indicated in column H.

All traffic control devices corresponding to these restrictions (such as marking and signs) are authorised for the purposes of the Land Transport (Traffic Devices) Rule 2004.

Related Information: Part 6 of the Land Transport (Road User) Rule 2004 imposes restrictions in relation to stopping, standing or parking near these bus stops.

Table 7: Resolutions concerning Restricted Parking in Gisborne (BUS Stop)

Columns

	Columns										
Α	В	С	D	E	F	G	Н	I	J		
ResID#	Road	Intersection	Parking Restriction	Park #	Distanc	Markin	Side	Shelter	Comments		
7.1	Abbott Street(20)	Gladstone Road	Bus Stop	51	196	Sign	LHS				
7.2	Aberdeen Road	Cobham Street	Bus Stop	81	220	Sign	RHS		Ayton Park		
7.3	Aberdeen Road (505)	Herbert Road	Bus Stop	121	35	Sign	RHS				
7.4	Aberdeen Road (537)	Stanley Road	Bus Stop	83	270	Marking	RHS		Eletrinet Sports		
7.5	Aberdeen Road (621)	Cook Street	Bus Stop	186		Sign	RHS		Te Wiremu House		
7.6	Andrew Street (4)	Lytton Steet	Bus Stop	60	90	Sign	LHS				
7.7	Andrew Street (40)	Tolerton Avenue	Bus Stop	61	61	Sign	LHS				
7.8	Andrew Street (40)	Redmond Street	Bus Stop	62	46	Sign	LHS				
7.9	Atkins Street	Lavenham Road	Bus Stop		55	Sign	LHS				
7.10	Blackpool Street (6)	Northcote Road	Bus Stop	57	50	Sign	LHS				
7.11	Bright Street	Palmerston Road	Bus Stop	4		Marking	LHS				
7.12	Centennial Cresent (32)	Childers Road	Bus Stop	55	120	Sign	LHS				
7.13	Chalmers Road (103)	Cochrane Street	Bus Stop	64	55	Sign	RHS				
7.14	Chalmers Road (103)	Birrell Street	Bus Stop	114	55	Sign	RHS				
7.15	Chalmers Road (105)	Oates Street	Bus Stop	63	55	Sign	RHS				
7.16	Chalmers Road (11)	Judd Street	Bus Stop	67	28	Sign	RHS				
7.17	Chalmers Road (51)	Wauchope Street	Bus Stop	66	0	Sign	RHS				
7.18	Chalmers Road (81)	Wauchope Street	Bus Stop	65	179	Sign	RHS				
7.19	Childers Road	Carnarvan Street	Bus Stop	44	45	Marking	RHS				
7.20	Childers Road	Derby Street	Bus Stop	43	175	Marking	RHS		Pak n Save		
7.21	Childers Road	Derby Street	Bus Stop	42	50	Marking	RHS		Pak n Save		
7.22	Childers Road	Grey Street	Bus Stop	41	18	Marking	RHS				
7.23	Childers Road	Disraeli Street	Bus Stop	45	130	Marking	RHS		YMCA		
7.24	Childers Road (463)	Roebuck Road	Bus Stop	46/47	60	Sign	Both				
7.25	Childers Road (492)	Stanley Road	Bus Stop	54	62	Sign	LHS				

	Ta	ble 7 (cont): F	Resolutions of	conce	ernin	a Res	tricte	d Parking in Gi	sborne
Α	В	С	D	E	F	G	Н		J
ResID#	Road		Parking Restriction			Sign or	Side	Shelter	Comments
7.00	01/11 D 1/(507)		D. OI		0	_	1.110		
7.26	Childers Road (537)	Collins Street	Bus Stop	53	0	Sign	LHS		
7.27	Childers Road (549)	Collins Street	Bus Stop	76	120	Sign	RHS		Orange Grove
7.28	Childers Road (625)	Ngaio Street	Bus Stop	74/75	195	Marking	Both		Whirikoka
7.29	Cliff Road	Main Road	Bus Stop		11	Sign	LHS		
7.30	Cliff Road	Main Road	Bus Stop	50	76	n or Mark	RHS		
7.31	Collins Street (19)	Abbott Street	Bus Stop	52	127	Sign	LHS		Queently and a
7.32	Customhouse Street	GladstoneRoad	Bus Stop	36/37	77	Marking	Both		Courthouse
7.33	Dalton Street (8)	Fleming Street	Bus Stop	12	32	Sign	LHS		
7.34	De Lautour Road (35)	Huxley Road	Bus Stop	23	103	Sign	LHS		Wester Oten store
7.35	De Lautour Road (61)	Daphne Street	Bus Stop	22	129	Sign	LHS		IllminiStreeter
7.36	De Lautour Road (85)	Daphne Street	Bus Stop	21	50	Sign	LHS LHS	<u> </u>	
7.37	De Lautour Road (99)	Owen Road	Bus Stop		43 42	Sign	LHS	<u> </u>	
7.38	Endevour (4)	Centennial Crescent	Bus Stop Bus Stop	40		Sign			Connet Count
7.39 7.40	Gladstone Road Gladstone Road	Roebuck Road Mill Road	1	48	210 0	Sign	Both LHS		Carpet Court
	Gladstone Road		Bus Stop		-	Marking	Both	Shaltar	Markings - no sign Pak n Save
7.41	-	Derby Street	Bus Stop		131	Marking	LHS	Shelter	
7.42 7.43	Gladstone Road Gladstone Road	Carnarvan Street Disraeli Street	Bus Stop Bus Stop		44 142	Marking	Both	Shelter	Countdown
7.43	Gladstone Road			49		Marking	Both		Repco
7.44		Stanley Road Carnarvan Street	Bus Stop	49	50 93	Marking	RHS		Rectory
7.45	Gladstone Road (379) Gladstone Road (459)	Roebuck Road	Bus Stop Bus Stop	120	93 95	Marking	RHS		
7.40	Gladstone Road (586)	Desmond Road	Bus Stop	50	95 66	Sign	LHS		
7.47	· · · · · · · · · · · · · · · · · · ·	Collins Street		- 50	57	Marking	Both		
7.40	Gladstone Road (624) Gladstone Road (689)	Cook Street	Bus Stop Bus Stop		161	Sign	RHS		
7.49	Gladstone Road (747)	Lytton Road	Bus Stop	69	80	Sign Sign	RHS		
7.50	Gladstone Road (791)	Aberdeen Road	Bus Stop	68	60	Sign	RHS		
7.52	Grey Street	Kahutia Street	Bus Stop	81	102	Marking	RHS	Shelter	Information centre
7.53	Hasiman Road	Back Ormond Road	Bus Stop	01	20	Sign	RHS	31161161	
7.54	Huxley Road (72)	Ida Road	Bus Stop	9	187	Marking	RHS	Shelter	
7.55	Ida Road (15)	Lorraine Street	Bus Stop	13	88	Sign	LHS	31161161	
7.56	Ida Road 45	Donna Street	Bus Stop	15	0	Sign	LHS		
7.57	Joanne Street	Gwyneth Place	Bus Stop		10	Sign	LHS	Shelter	
7.58	James Street (19)	Ayton Street	Bus Stop	124	60	Sign	RHS	5000	
7.59	Kahutia Street	Bright Street	Bus Stop	40	46	Sign	Both	<u> </u>	
7.60	Kahutia Street (139)	Peel Street	Bus Stop		5	Sign	LHS	<u> </u>	Turanga Ararau
7.61	Kahutia Street	Lowe Street	Bus Stop		96	Marking	RHS		Bunnings
7.62	Kahutia Street	Customhouse Street	Bus Stop	38/39	20	Marking	Both		Three rivers Medical
7.63	Lawrence Street (11)	Lawrence Place	Bus Stop	119	185	Sign	LHS		
7.64	Lawrence Street (55)	Lawrence Place	Bus Stop	118	63	Sign	RHS		
7.65	London Street (6)	Wainui Road	Bus Stop	30	187	Sign	LHS	<u> </u>	
7.66	Lytton Road (102)	Aberdeen Road	Bus Stop	77/78	287	Marking	Both		Harry Barker
7.67	Lytton Road (139)	Gladstone Road	Bus Stop	70/71	94	Sign	Both		, Sanoi
7.68	Lytton Road (16)	Keiha Street	Bus Stop	102/103	46	Marking	Both	<u> </u>	Lytton WeStreet
7.69	Lytton Road (169)	Bulwer Street	Bus Stop	7	114	Marking	RHS	Shelter	Lytten Webtreet
7.70	Lytton Road (199)	Karamu Street	Bus Stop	ŕ	67	Marking	RHS	010101	
7.71	Lytton Road (222)	Titoki Street	Bus Stop	8	50	Marking	LHS	Shelter	Shops
1.11	Lytton Road (32)	Emily Street	Bus Stop	105/104		Marking	Both	51010	Lytton High

	Ta	ble 7 (cont): F	Resolutions o	conce	ernin	g Res	stricte	d Parking in Gi	isborne
Α	В	С	D	Е	F	G	Н		J
ResID#	Road	Intersection	Parking Restriction	Park #	Distanc		Side	Shelter	Comments
						g			
7.73	Lytton Road (80)	Aberdeen Road	Bus Stop	79/80	83	Sign	Both		
7.74	Maki Street	Rutene Road	Bus Stop		172	Sign	LHS		BP Streetation
7.75	Monkhouse Street	Parkinson Street	Bus Stop		250	Sign	LHS		
7.76	Monkhouse Street	Endeavour Street	Bus Stop		96	Sign	LHS		
7.77	Munro Street (13)	Train	Bus Stop	59	350	Sign	LHS		
7.78	Munro Street (55)	Train	Bus Stop	58	50	Sign	LHS		
7.79	Murdoch Road	Edelsten Place	Bus Stop		4	Sign	RHS		
7.80	Newton Street (28)	Ailce Street	Bus Stop	14	40	Sign	RHS		
7.81	Ormond Road (60)	Stafford Street	Bus Stop		118	Sign	Both		
7.82	Ormond Road (118a)	Hall Street	Bus Stop	106/107	116	Sign	Both		
7.83	Ormond Road (15)	Fitzherbert Street	Bus Stop	112/113	56	Sign	Both		
7.84	Ormond Road (212)	Mangapapa Road	Bus Stop	88/89	70	Sign	LHS		
7.85	Ormond Road (221)	Wi Pere Street	Bus Stop	5	417	Marking	RHS	Shelter	GoRoadon's Pharmacy
7.86	Ormond Road (228)	Rua Street	Bus Stop	90/91	71	Marking	Both		Mangapapa School
7.87	Ormond Road (254)	Hospital Road	Bus Stop	92/93	57	Sign	Both		
7.88	Ormond Road (288A)	Buchanan Street	Bus Stop	96/97	50	Sign	LHS		
7.89	Ormond Road (293)	Hospital Road	Bus Stop	94/95	103	Sign	RHS		
7.90	Ormond Road (334)	Valley Road	Bus Stop	100/101	32	Sign	Both		
7.91	Ormond Road (355)	Winter Street	Bus Stop	98/99	110	Sign	LHS		Shops
7.92	Ormond Road (360)	Riperata Street	Bus Stop	5/116	370	Marking	LHS		
7.93	Ormond Road (44)	MacLean Street	Bus Stop	110/111	105	Sign	Both		
7.94	Ormond Road (74)	Fox Street	Bus Stop	108/109	91	Sign	Both		
7.95	Ormond Road(160)	Wi Pere Street	Bus Stop	86/87	83	Sign	Both		Evan's Funeral Services
7.96	Owen Road (41)	Tyndall Road	Bus Stop	1	205	Marking	LHS	Shelter	
7.97	Owen Road (69)	Tyndall Road	Bus Stop	20	36	Sign	LHS		
7.98	Paraone Road (13)	Worsley Street	Bus Stop	15	186	Sign	LHS		
7.99	Paraone Road (37)	Worsley Street	Bus Stop	16	47	Sign	LHS		
7.100	Paraone Road (63)	Murdoch Road	Bus Stop		190	Sign	LHS		
7.101	Pickering Street (34)	Dalton Street	Bus Stop	11	83	Sign	RHS		
7.102	Pickering Street (8)	Edison Street	Bus Stop	10	37	Sign	RHS		
7.103	Ranfurly Street (75)	Endcliffe Road	Bus Stop	31	48	Sign	RHS		VMCA
7.104	Roebuck Road	Gladstone Road	Bus Stop	20	290	Marking	LHS		YMCA
7.105	Rutene Road	Hinaki Street	Bus Stop	28	36	Sign	LHS		
7.106 7.107	Rutene Road (183) Rutene Road (209)	De Lautour Road	Bus Stop Bus Stop	26 24	274	Sign	LHS LHS	<u>├</u>	
	Rutene Road (209) Rutene Road (109)	De Lautour Road		24	100 205	Sign	LHS	<u>├</u>	
7.108	()	Maki Street	Bus Stop		205 87	Sign	LHS	<u>├</u>	
7.109	Rutene Road (5)	Hirini Street	Bus Stop Bus Stop	117	63	Sign	RHS	├	
7.110 7.111	Tyndall Road (177)	Halley Street	Bus Stop Bus Stop	2	63 51	Sign	RHS	<u>├</u>	
7.111	Tyndall Road (42)	Huxley Road	Bus Stop	2 123	51 11	Sign	RHS		
7.112	Valley Road (40) Valley Road (6)	James Street George Street	Bus Stop	123	11	Sign Sign	RHS	├	
7.113	Wainui Road (224)	Craig Road	Bus Stop	122	175	Sign	RHS	├	YMCA - Kaiti
7.114		Rutene Road	Bus Stop Bus Stop	3	238		RHS	Chalter	Kaiti Mall
7.115	Wainui Road (502) Wainui Road	Harris Street	Bus Stop Bus Stop	3 34/35	238 62	Marking Sign	RHS	Shelter	
7.110	Wainui Road Wainui Road	Maki Street	Bus Stop	32/33	62 81	-	Both		
7.117	Wainui Road	Maude Street	Bus Stop	29	37	Sign	RHS		
1.110	Walliul Roau	Mauue Slieel	Bus Stop	29	37	Sign	NH3		

	Table 7 (cont): Resolutions concerning Restricted Parking in Gisborne										
Α	В	С	D	E	F	G	Н	I	J		
ResID#	Road	Intersection	Parking Restriction	Park #		Sign or Markin g	Side	Shelter	Comments		
7.120	Wainui Road (200)	Shaw Street	Bus Stop	25	28	Sign	Both				
7.121	Wainui Road (552)	Matthews Road	Bus Stop	19	30	Sign	RHS				
7.122	Wainui Road (576)	Worsley Street	Bus Stop	18	210	Sign	RHS				
7.123	Wainui Road	Wilson Street	Bus Stop		303	Sign	RHS				
7.124	Winter Street	James Street	Bus Stop	127	77	Sign	RHS				
7.125	Winter Street	James Street	Bus Stop	126	265	Sign	RHS				
7.126	Worsley Street (22)	Paraone Road	Bus Stop		52	Sign	RHS				
7.127	Worsley Street (4)	Steele Road	Bus Stop	17	56	Sign	RHS				

The following resolutions are made under clause 16 of the Tairāwhiti Traffic and Parking Bylaw 2021 ("Bylaw").

The driver of a vehicle (excepting riders of bicycles who may travel in the opposite direction specified in this resolution) on a One Way Road must travel only in the direction as specified in column I of table 8.

In this resolution, unless the context otherwise requires,

(a) terms have the same meaning as in the Bylaw,

(b) One Way Road means any area described in table 8 below, being a place on the road specified in column B, from the side road centreline or feature specified in column C, for the distance between the start and end points specified in column D and E respectively.

All traffic control devices corresponding to these restrictions (such as marking and signs) are authorised for the purposes of the Land Transport (Traffic Devices) Rule 2004.

Table 8: Resolutions concerning One way Restrictions in Gisborne City

	Columns										
Α	A B C D E F G H I J										
ResID#	Road	Intersection	Start	End		Markin	Side	Direction of Travel	Comment		
8.1	Queens Drive	Ranfurly Street	130	710	580	Both	N/A		Poho-o-Rawiri Marae Enterance - 1st Lookout		
8.2	Titirangi Drive	Queens Drive	0	1663	1663	Both	N/A		1st lookout - Cattle Stop		
8.3	Gardner Place	Iranui Road	64	309	245	Sign	N/A				
8.4	Eden Place	Carnarvon Street	63	206	143	Both	N/A				
8.5	Elgin Lane	Lytton Road	0	125	125	Both	N/A				

The following resolutions are made under clause 8 of the Gisborne District Council Traffic and Parking Bylaw 2021 ("Bylaw"). The driver or person in charge of a vehicle must not stop, stand or park the vehicle in a Clearway during the hours of operation indicated in column J.

In this resolution, unless the context otherwise requires,

(a) terms have the same meaning as in the Bylaw,

(b) A Clearway means any area described in table 9 below, being a place on the road specified in column B, from the side road centreline or feature specified in column C, for the distance between the start and end points specified in column E and F respectively, on the side of the road indicated in column I.

All traffic control devices corresponding to these restrictions (such as marking and signs) are authorised for the purposes of the Land Transport (Traffic Devices) Rule 2004.

Table 9 Resolutions concerning Clearway Restrictions in Gisborne City

	Columns										
Α	В	С	D	E	F	G	Н	I	J		
ResID#	Road	Intersection	Description	Start	End	Distance	Sign or Marking	Side	Hours of operation		
9.1	Gladstone Road	Customhouse Street	CLEARWAY	25	100	75	Both	LHS	11pm - 5am Mon-Sun		
9.2	Gladstone Road	Customhouse Street	CLEARWAY	30	105	75	Both	RSH	11pm - 5am Mon-Sun		
9.3	Peel Street	Gladstone Road	CLEARWAY	6	128	122	Both	LHS	11pm - 5am Mon-Sun		
9.4	Peel Street	Gladstone Road	CLEARWAY	58	128	70	Both	RSH	11pm - 5am Mon-Sun		
9.5	Rutene Road	Maki Street	CLEARWAY	67	106	39	Both	LHS	8- 9 am 2-3 pm Mon-Thur and 8-9 am 12.15 - 1.15 Fri		
9.6	Rutene Road	Hinaki Street	CLEARWAY	181	192	11	Both	RSH	8- 9 am 2-3 pm Mon-Thur and 8-9 am 12.15 - 1.15 Fri		

The following resolutions are made under clause 18 of the Tairawhiti Traffic and Parking Bylaw 2021 ("Bylaw").

The parts of road a marked as a special vehicle lane in the form of a cycle lane are restricted to cycles at all times, except where interrupted by bus stops.

In this resolution, unless the context otherwise requires,

(a) terms have the same meaning as in the Bylaw,

(b) Special Vehicle Lane (Cycle Lane) means any area described in table 10 below, being a place on the road specified in column B, from the side road centreline or feature specified in column C, for the distance between the start and end points specified in column E and F respectively.

Table 10: Resolutions concerning Special Vehicle Lane (Cycle Lane) Restrictions in Gisborne City

	Columns										
Α	A B C D				F	G	Н	I	J		
ResID#	Road	Intersection	Description	Start	End		Sign or Marking	Side of Road	Comment		
10.1	Childers Road	Peel Street	Painted Cycle Lane	15	3430	3415	Marking	Both	Peel Street to Chalmers Road		
10.2	Ormond Road	Vogel Street	Painted Cycle Lane	13	3890	3877	Marking	Both	Vogle Street to Lytton		
10.3	Gladstone Road	Derby Street	Painted Cycle Lane	35	3420	3385	Marking	Both	Derby Street to Campion Road		
10.4	Lytton Road	Ormond Road	Painted Cycle Lane	27	37100	37073	Marking	Both	Ormond Road to Awapuni Road		
10.5	Stanley Road	Gladstone Road	Painted Cycle Lane	58	1372	1314	Marking	Both	Gladstone Road to Awapuni road		

The following resolutions are made under clause 18 of the Tairawhiti Traffic and Parking Bylaw 2021 ("Bylaw").

The parts of road a marked as a special vehicle lane in the form of a cycle lane are restricted to cycles at all times, except where interrupted by bus stops.

In this resolution, unless the context otherwise requires,

(a) terms have the same meaning as in the Bylaw,

(b) Special Vehicle Lane (Cycle Lane) means any area described in table 10 below, being a place on the road specified in column B, from the side road centreline or feature specified in column C, for the distance between the start and end points specified in column E and F respectively. All traffic control devices corresponding to these restrictions (such as marking and signs) are authorised for the purposes of the Land Transport (Traffic Devices) Rule 2004.

Table 11: Resolutions concerning Shared Path Restrictions in Gisborne City

	Columns										
Α	В	С	C D E F G H I J						J		
ResID#	Road	Intersection	Description	Start	End		Sign or Marking	Side of Road	Comment		
11.1	Crawford Road	Wainui Road	Separated Cycle lane	0	86	86	Both	LHS	Wainui Road to Hirini Street		
11.2	Crawford Road	Wainui Road	Separated Cycle lane	86	920	834	Both	RHS	Wainui Road to Hirini Street		

The following resolution is made under clause 17 of the Tairawhiti Traffic and Parking Bylaw 2021 ("Bylaw"). The turning of any vehicle in contravention of a Left or Right turn restriction is prohibited. A Left or Right Turn restriction means any location described in table 12 below, being a place on the road specified in column B, from the side road centreline or feature specified in column C, for the distance from the side road centreline or feature specified in column E.

	Table 12: Resolutions concerning No Turn Restrictions in Gisborne City										
Resolution ID#	Road	Discription	Distance (M)	Asset Type							
12.1	Stanely Road	Centennial Marine Drive	26	No Right Turn							
12.2	Childers Road	Elgin Lane	0	No Right Turn							
12.3	Awapuni Road	Awapuni School Entrance	0	No Right Turn							
12.4	Reads Quay	SH35	0	No Right Turn							
12.5	Esplanade	SH35	0	No Right Turn							
12.6	Graham Road	Te Wharau School	0	No Right Turn							